



Image courtesy of Patrick Peters.




Our Town Study Area Inter-park Bikeway OST/Almeda (TIRZ 7) Area



ten mile walk radius five mile walk radius





METRORail Transfer Stop

This Southeast Houston map contains many street, public transportation and waterways connections to the approximately four square mile study area (turquoise broken line). The map outlines the transformative potential that area residents can achieve through implementing their strategic plan that turns the area's assets into an exemplary health and wellness district for the residents, local businesses and institutions, the land, waterways and environment.

Southeast Houston Arts Initiative

ACTIVITIES REPORT | STRATEGIC PLAN | EVALUATION

2011-2012

Carroll Parrott Blue Steve Spillette Gwen Fedrick Southeast Houston Transformation Alliance

TABLE OF CONTENTS

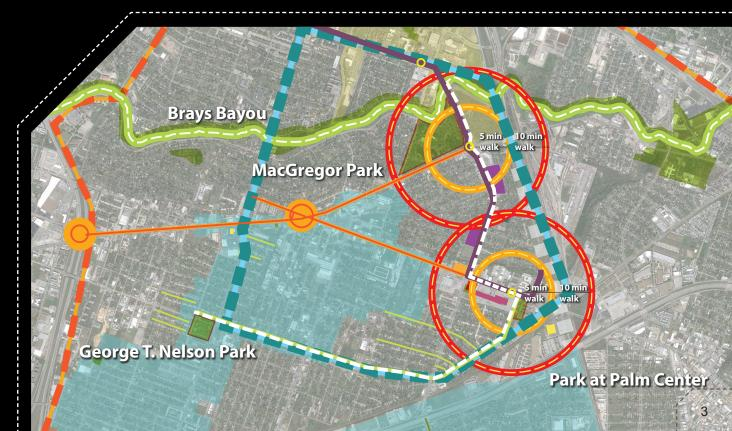
.____İ

PROLOGUE	
Executive Summary	04
Creative Placemaking Strategic Plan	
The Place	06
The Team	09
THE REPORT	
Our Town Southeast Houston: Pathways to Southeast Houston's Future	12
Why Southeast Houston?	
The Our Town Program	
Lessons Learned	
Accomplishments: Creating a New Vision	
Appendices	25
VISUAL INDEX	28
THE EVALUATION	
Cutting Teeth on Creative Placemaking: The Southeast Houston Arts Initiative	
(complete listing on page 45)	45
Executive Summary	
Introduction	
Background	49
Initial Impacts	55
Strengths, Challenges and Lessons Learned	58
Conclusions	
Appendices	72

PROLOGUE

Southeast Houston lies about three miles southeast of Houston's central business district, with the major institutions of the University of Houston and Texas Southern University falling between. Rice University and Texas Medical Center are also south of the central business district, but are west of Southeast Houston. The area is primarily populated by older African-Americans with a growing younger Latino population. Southeast Houston currently tracks below the city in terms of income; nearly 60% of all households earn less than \$40,000, and 37.3% earning under \$20,000, whereas Houston's overall median income is \$42,962.

This map details a bicycle pedestrian pathway connecting to three parks (white dotted line), a new transit line (purple line), two new street restorations (orange lines) and an upcoming Brays Bayou east to west bicycle pedestrian pathway (lime green and white dotted line) that connects adjourning communities to this city's 31-mile waterway.



SOUTHEAST HOUSTON ARTS INITIATIVE EXECUTIVE SUMMARY

The Southeast Houston Arts Initiative report is the result of a yearlong community engagement work accomplished through a National Endowment for the Arts Our Town award leveraged with additional funding and in-kind support. During this time, inspired Southeast Houston residents contributed their values and history toward a positive transformation of their community, envisioning improvements that will enhance the physical environment through community-based creative placemaking by incorporating well-designed artistic and cultural projects.

One result of Our Town is the Southeast Houston Transformation Alliance (SEHTA), a resident leadership group developed through the Initiative's process. SEHTA is committed to its new strategic plan, based on a big idea of "healthy connectivity", a network of destinations that promotes personal and environmental health and wellness.

The strategic plan includes:

- Creating a safe bike/hike trail radiating from the Palm Center to connect the three park destinations, new civic facilities, upgraded streets, and the area's new rapid transit line;
- Creating spaces for cultural programming (e.g., community gardens, farmers' market, art and performance art fairs, artistic enhancements and Palm Center, a local business incubator and civic mall); and
- Weaving in educational, culturally relevant and artistic digital experiences for all (e.g., QR codes, art and media installations, and related web and social media channels).

The main report describes the community process that resulted in this strategic plan and a detailed description of plan's key concepts.

The second report is a third-party evaluation of the effort that led to the results as previously described.

Also included are two visual indexes. The first visual index describes the Southeast Houston area location and team. The second visual index showcases the year's activities. The two report appendices include the background documents that supported the process in the form of a series of charts based on data acquired for the initiative.

It is hoped that this material will provide valuable lessons for others interested in creating community enhancement initiatives via creative placemaking.



SOUTHEAST HOUSTON ARTS INITIATIVE CREATIVE PLACEMAKING STRATEGIC PLAN EXECUTIVE SUMMARY



The goal of Southeast Houston Arts Initiative is to achieve positive transformation of Southeast Houston through communitybased creative placemaking – empowering residents to bring values and community history to effect change through well-designed improvements to the physical environment enhanced by artistic and cultural expression projects.

How is This Goal Being Achieved?

A \$100,000 National Endowment for the Arts Our Town award to University of Houston Research Professor Carroll Parrott Blue with the objective of developing a Creative Placemaking Strategic Plan.

Plan through a 2011–2012 planning process that included:

- · Six listening sessions on topics relevant to the condition and growth of Southeast Houston
- Three seminars featuring placemaking experts
- Four field trips and tours
- A survey of over 300 community members
- · Community meetings and seminars with approximately 200 listed attendees
- A community celebration and workshop that included digital storytelling, photography, object scanning, and community mapping
- A community charrette that generated placemaking ideas from interested residents, artists, and designers

Guiding Principles

Three guiding principles emerged from the community's input and participation:

- Personal and environmental health, wellness, and nutrition
- Urban connectivity
- Community organization empowerment

Big Idea – Healthy Connectivity

The strategic plan's big idea is healthy connectivity – a network of destinations that promote personal and environmental health and wellness which include:

- 1. The soon-to-be-built Outdoor Demonstration Platform and storage shed in the Park at Palm Center Community Garden includes:
 - Artistic and environmentally friendly design
 - Interactive physical and digital educational information promoting nutrition and fresh foods
 - · Reflecting the values and input of the community
- 2. A safe and pleasant bike/hike trail to connect community destinations and facilitate transit connections such as METRORail stations and METRO buses
- 3. A community-based organization conceived during the planning process to shepherd implementation and fundraising
- 4. Incremental implementation of network segments to build the management capacity and design expertise of the community organization over time

Initial Projects

This community organization has already undertaken a set of initial projects:

- 1. Extensive architectural history reports on Palm Center and MacGregor Park (completed)
- 2. Temporary landscape beautification (winter 2012-2013)
- 3. "BayouVoices" youth and teen outreach through a website and social networking program partnering Southeast Houston Arts Initiative and Third Ward Sustainability Initiatives (fall 2012)
- 4. A showcase event for the Park at Palm Center's cultural assets (winter 2013)
- 5. Park at Palm Center showcase event for the cultural assets (winter 2013)
- 6. GIS Enterprise Southeast Houston website (winter 2013)

Next Steps

The next major project will involve the following activities in the Palm Center Corridor:

- 1. Connect the corridor's triple park destinations with a safe bike/hike trail
- 2. Create spaces for cultural programming: farmers' market, art fair, artistic enhancements, and a local business incubator
- 3. Weave in educational, culturally relevant, and artistic digital experiences: QR codes, art and media installations, and related web and social media channels

THE PLACE



Originally defined by a waterway near lush green-filled lands, Southeast Houston developed into a 1950s bedroom community for blue collar whites with a legendary thriving Palms Center, Houston's first outdoor shopping mall. The 1970s integration brought middle-class African-American into the area and Palm Center suffered mall death in the 1980s.



1900s



1950s







1940s









Photo Credit: © Houston Chronicle

Southeast Houston is now in the throws of a number of major infrastructure and land use changes. Spillette Consulting's demographic analysis indicates that 83% of households are Black, with Hispanic headed households comprising 8.5%. Renter and owner households are split nearly 50/50, and over 40% of owner-occupied households were headed by Blacks aged 65 or older. Project stakeholders anticipate that the socio-economic composition of the area's residents may shift due to impending physical developments.

PRESENT

















Images courtesy of Emily Peacock/TLC2.



THE PLACE FUTURE



Original community garden plans.



Outdoor Demonstration Platform that won a 2012 Keep Houston Beautiful Honorable Mention award.



A projected view of a completed community garden that will be officially opening in spring 2013.

Webpage image for www.bayouvoices.org



Windscreen for one of the Southeast Houston Transit Line stations due to open in late 2014.

THE TEAM





Carroll Parrott Blue University of Houston The Dawn Project

Through the University of Houston's Southeast Houston Arts Initiative (The Initiative) and The Dawn Project's (Dawn) 501(c)(3) non profit, Carroll Parrott Blue employs art, media and urban planning to foster community engagement by working groups of citizens and arts and design professionals. Based on an increasing success in encouraging citizens to participate more effectively in civic dialogues, the Initiative and Dawn cultivate the storytellers who invent our future.



Steve Spillette Spillette Consulting

Spillette Consulting offers customized strategic approaches to city building and consensus-driven solutions for clients and communities.

Founder Steve Spillette uses his real estate and public policy expertise with forward-thinking planning to craft positive and lasting solutions.



Gwen Fedrick Grace Strategic Consulting

Founded by Gwen Fedrick in 2008, Grace Strategic Consulting supports individuals, small businesses and community organizations in the areas of workforce diversity, stakeholder affairs and human resources.

Fedrick's 25 years of experience in senior management at Metropolitan Transit Authority of Harris County, Texas, Communities in Schools, among others, contributes to the firm's experience.



Southeast Houston Leadership Group



The members of the new Southeast Houston Transformation Alliance's leadership team come from this group of Southeast Houston area civic club presidents and their allies.

Jack Yates High School Photography Group



The Houston Advanced Research Center and Jack Yates High School's Third Ward Sustainability Project is partnering with the Southeast Houston Arts Initiative and the Southeast Houston Transformation Alliance to co-direct BayouVoices – www.bayouvoices.org, a website/blog that does community outreach and delivers information about our two projects. This photograph consists of members of both groups along with University of Houston faculty.

The next page details the names of some of the project's participants.

CONVENERS Carroll Parrott Blue • Steven Spillette • Gwen Fedrick **SPONSORS** University of Houston • National Endowment for the Arts • OST/Almeda Corridors Redevelopment Authority – TIRZ #7 · Asakura Robinson · Houston Advanced Research Center (HARC) GraphTec • Texas Learning & Computation Center • The Dawn Project • Houston Texans YMCA United Galvanizing Inc. • Houston Business Development, Inc. • National Association of Minority Architects, Houston Branch (HNOMA) SOUTHEAST HOUSTON LEADERSHIP TEAM Preston Roe • Paulette Wagner • Pauline Brown • Wilbert Taylor • Paul Cotton • Breanna Cotton • Roland Cotton • Cean Cotton • Cavanaugh Nweze • Myra Fleeks PARK AT PALM CENTER FABRICATION TEAM Judge Zinetta Burney • Theola Petteway • Grant Wiley, Jr. • P. Anderson Stoute · Oletha Jacobs · Michelle Barnes CITY OF HOUSTON Joe Turner · Lisa Johnson · Minnette Boesel • Richard Odlozil • Karen Haller • Wanda Adams • Roosevelt Weeks • Rhea Lawson • Terry Garner • Linda Bass ASAKURA ROBINSON/SOCIAL AGENCY LAB Keiji Asakura Jessica Krug · Zakcq Lockrem · Tara Mather · Alexandra Miller • Maria Vidart • Kareeshma Ali HOUSTON ARTS ALLIANCE Jonathon Glus • Matthew Lennon HOUSTON BUSINESS DEVELOPMENT, INC. Marlon Mitchell
Angie Vera
Raguel Solis METRO Antoine Bryant. Kim Williams • Andrea Riley • Shaida Libhart • Dawn Paul HOUSTON ADVANCED RESEARCH CENTER (HARC) Krist Bender · Robert Harriss · Zack Vernon · Lee Graham · Matthew Williams · Ray Carrington, III · Anna Bass · Johnny Hanson · Scott Wharton TEXAS LEARNING & COMPUTATION CENTER (TLC2) Rosalinda Mendez • Ioannis Konstantinidis · Jennifer James · Angela Williams · Sarah Sweaney · Debbi Davis Michael Brims
 Emily Peacock
 Judy Cox
 Chris Peterson
 Robert Honeyman
 Susan Geesey · Sandra Johnson · William Bradshaw · Jessica Crowley UNIVERSITY OF HOUSTON Provost John Antel • Patrick Peters • Cheryl Beckham • Silbylle Hagmann • Beckham Dorsett · Jose Baez-Franceschi · Karen Farber · Patrick Peters · James E. Anderson UH ARCHITECTURE STUDENTS Raul Baez · Sammy Butts · Robert Cecala · Aldo Diaz · Susan George · Longinos Gutierrez · William Hoang · Quysi van Huynh · Leticia Lopez · Nadia Mohamed · Hai Vu UH GRAPHIC COMMUNICATIONS STUDENTS Valeria Cortez · Lana Flores · Jorge Robles · Sara Faizpour · Kenneth Grove · Diana Mantilla · Osama Ashawa · Edgar Cordova · Michael Edwards · Annette Elizalde · Thao Huynh · Joie Chung · Robin Klesel · Sandra Rojas • Dustin Tong • Taylor Weaver • Rachel Flores • Danielle Garbouchian • Louis Pitre II Thi Ho • Elena Tubb • Tian Wei Yu • UH RESEARCH STUDENTS Gabriel Durham • Laura Evanoff · Emmanuel Oni · Jerrilyn Hayes · Kamil Khan NATIONAL ASSOCIATION OF MINORITY ARCHITECTS, HOUSTON BRANCH (HNOMA) Montunrayo Badru Timothy Mose
 LaTanya Richardson
 Terry Smith
 Anzilla Gilmore
 Jimeca Sims
 Stennis Lenoir • Antoine Bryant • Maxwell Price • Wilbert Taylor • Bryan Waters • Sean Bolden • Michelle Curry · Cedric Douglas **ADVISORS** Ann Hamilton · Gary Edmondson · Kevin Conlin · George Kingsley III • Fred Dally • Roskan Okan-Vick • Garnet Coleman • Dwight Boykins • Robert Schwartz Raouf Farid
 Carlotta Brown
 Katie Murray
 Cheryl Parker
 Percy Creuzot
 Sharone Mayberry Doreen Stoller
 Guy Hagstette
 Alvia Wardlaw
 Nichole Robinson
 Teddy McDavid
 Sharon Johnston • Kristin DeVille • Tarsha Gary • Jesse Lott • Lola Daniel • Monica Pope • Linda Shearer • Robert Miles Kemp · Priscilla Graham · Rick Lowe · Cedric Douglas · Carrie Schneider · Maurice Cox · Cynthia Nitkin · Natalia Beard · Lachelle Robotham · Shannon Buggs · Step MacDougal · Wayne Wade • Paul Charles • Jason MacLemore • Robert Muhammad • Steve Granson • Tai Ingram Eric Coleman
 Andrea Johnson
 Sara Kellner
 David Fedrick
 Anne Gadwa Nicodemus

THE REPORT

OUR TOWN SOUTHEAST HOUSTON:

Pathways to Southeast Houston's Future March 2011 - August 2012

Why Southeast Houston?

The portion of Houston east of State Highway 288 and south of Interstate 45 has a storied history of both problems and achievement, challenges and opportunities, constancy and change. Its oldest portion, the Greater Third Ward area, is one of Houston's oldest traditionally African-American neighborhoods and has increasingly gained attention for its activism, protection of neighborhood historical assets, and proactively seeking community improvement. The Riverside area and other neighborhoods to the south of Third Ward are experiencing renewed residential investment. Two college campuses, Texas Southern University and the University of Houston, control large areas adjacent to Third Ward and have their own plans for improvement.

However, just to the south and southeast of the aforementioned areas is a collection of 1950s-era subdivisions and commercial areas that, until now, had never been given a collective moniker. This section of the city contains long-established major anchors in MacGregor Park and Palm Center (formerly Palms Center). While it has been fortunate to have active civic clubs within each subdivision, it had not heretofore united collectively for a planning effort – until major changes prompted by a series of public investments began to occur. This area was ripe for a pulling together and strategic visioning to address potential changes on a variety of levels – infrastructure, social systems, and art. Thus was birthed a new designation for this section of the city, "Southeast Houston."

Changing Neighborhood in a Thriving Region

Houston's economy stands out nationally as one that has weathered recent economic challenges in robust fashion. Its energy and medical industries have brought surging employment across a variety of occupations and income levels. The region attracts new residents from not only elsewhere in the nation but also from around the world. Its overall population profile, historically dominated by Anglos and African-Americans, has broadened to include a rapidly expanding Hispanic component and increasingly an Asian-American one as well.

These changes are reflected in the Southeast Houston community. It began as an Anglo middle class neighborhood in the 1950s, rapidly turned over to an African-American population in the late 1960s and early 1970s, and now includes an expanding Hispanic population, plus a sprinkling of new residents of all ethnicities. Many residents are low income but new and renovated housing catering to higher income residents is broadening the income profile. Longtime residents, often retired seniors, continue to provide community leadership, but potential exists for a new, younger set of community members to provide new energy and ideas.

Emerging and Re-Invigorated Assets

Another attraction of Southeast Houston is the tremendous public and institutional investments that are occurring in

the area. A new METRO light rail line, two new schools, a planned new library building, and a recently completed YMCA are raising the area's profile. An upcoming investment in Brays Bayou will create a new opportunity to interact with the area's natural environment and enhance mobility with a new regional multi-use trail. A neglected natural drainage, Kuhlman Gully, presents a nascent opportunity for additional open space. The Palm Center, having changed from its role as a community shopping destination to a home for government and civic groups, is looking forward to a redesign and repositioning under its current institutional owner.

A particular opportunity presented itself in the form of a new park, the Park at Palm Center. Located adjacent to Palm Center and the planned terminal station of the light rail line, it has the potential to be a multi-dimensional space offering green space, recreation, social interaction, and self-improvement facilities and programming. A contiguous vacant plot is slotted to become a community garden. This new community public space provides an immediate opportunity to engage stakeholders in finding ways to enhance this public asset and help it to leverage further positive changes for its neighborhood.

The NEA Our Town Grant: A Special Opportunity

As all of these changes have been occurring, the National Endowment for the Arts produced a new grant program, Our Town, which was uniquely tailored to address the situation of the Southeast Houston community. The Park at Palm Center and the adjacent community garden could be a space that includes art and cultural expression elements that reflect the character and aspirations of area residents, businesses, and other stakeholders. The other public spaces and infrastructure in Southeast Houston - from the new library building to the light rail corridor to other parks – could be a forum for amplifying the themes and ideas that express this character and aspirations. The deployment of a strategy that promotes these themes and ideas could form the core of an effort for social and economic transformation. Our Town would represent a way of funding a process that would allow these themes and ideas to emerge, with the additional benefit of producing concepts for specific art and cultural expression projects.

The Our Town Program

While "art districts" and "public art" have been seen as ingredients for good urban planning and design for decades, a new way of viewing art and cultural expression projects is emerging. The National Endowment for the Arts (NEA) has taken a leadership role in this evolution by creating the Our Town program. Southeast Houston is embracing this perspective to guide its own transformation.

NEA's Creative Placemaking Initiative

In 2011, the NEA created the Our Town program to provide 51 grants, ranging from \$25,000 to \$250,000 for projects that contribute toward the livability of communities and help transform them into lively, beautiful, and sustainable places with the arts at their core – the philosophy of "Creative Placemaking." Our Town is investing in creative and innovative projects in which communities, together with their cultural organizations and artists, are looking to increase their livability. The specific goals include:

- · Improve quality of life for community members
- Encourage creative activity
- · Create community identity and a sense of place
- Revitalize local economies

All Our Town projects must reflect a partnership that will provide leadership for the project. These partnerships must involve at least two organizations: one a non profit design or cultural organization, and one a government entity. Recipients are encouraged to engage additional partners comprising an appropriate variety of entities such as foundations, arts organizations and artists, non profit organizations, design professionals and design centers, educational institutions, real estate developers, business leaders, and, as well as, public and governmental entities. In addition, each Our Town project must have:

- A systemic approach to civic development with a persuasive vision for change
- Clearly defined civic development goals and objectives that recognize and define a central role for the arts in community life
- An action plan aligned with the project vision and civic development goals
- A funding plan that is appropriate, feasible, demonstrates strong community support, and includes a well-conceived sustainability strategy

The creative placemaking concept is at the heart of the Our Town program. According to the NEA white paper, *Creative Placemaking*, the concept is described as follows:

In creative placemaking, partners from public, private, non profit, and community sectors strategically shape the physical and social character of a neighborhood, town, city, or region around arts and cultural activities. Creative placemaking animates public and private spaces, rejuvenates structures and streetscapes, improves local business viability and public safety, and brings diverse people together to celebrate, inspire, and be inspired.

In turn, these creative locales foster entrepreneurs and cultural industries that generate jobs and income, spin off new products and services, and attract and retain unrelated businesses and skilled workers. Together, creative placemaking's livability and economic development outcomes have the potential to radically change the future of American towns and cities.

- Ann Markusen, Markusen Economic Research Services – Anne Gadwa, Metris Arts Consulting Creative Placemaking, white paper for The Mayors' Institute on City Design, a leadership initiative of the National Endowment for the Arts in partnership with the United States Conference of Mayors and American Architectural Foundation, 2010.

Objective for Southeast Houston

The core of the funding for Our Town Southeast Houston initiative comes from a \$100,000 grant from the National Endowment for the Arts (NEA) to the University of Houston (UH), under the supervision of NEA principal investigator and UH Research Professor Carroll Parrott Blue. This report covers the period from March 2011 to May 2012. The NEA funding covers from October 2011 to May 2012. The initiative has brought together community residents and stakeholders with artists and design professionals to develop a strategic plan that unites all of the area's renovation and improvement projects in a manner that expresses the community's values and wishes.

The Our Town Strategic Visioning process for the Palm Center area has comprised two parallel objectives:

- 1. A creative placemaking strategic plan described in this report for the Our Town study area (see map), focusing on key public space opportunity locations.
- 2. An initial set of pilot projects developed by the community in a collaborative dialogue with a group of artists, architects, landscape architects, technology experts, educators, and others.

The process has been led by the University of Houston under the direction of Carroll Parrott Blue, a research professor in the Center for Public History. She has overseen a team of consultants to produce this strategic plan:

- Spillette Consulting coordinated the plan process and authored the deliverable reports
- · Grace Strategic Consulting coordinated community outreach
- Metris Arts Consulting evaluated the process and outcomes, which were submitted to the NEA

Carroll Parrott Blue profile

Carroll Parrott Blue is a University of Houston (UH) research professor at the UH Center for Public History and the Texas Learning & Computation Center. She is the NEA Our Town Southeast Houston Arts Initiative's principal investigator. Blue is an award-winning filmmaker, author, and interactive multimedia producer. The Dawn Project, her 501 (c)(3) non profit organization, employs media making to help citizens participate more effectively in civic engagement and community development. Blue's work includes The Dawn at My Back: Memoir of a Black Texas Upbringing (Dawn). Dawn's companion DVD-ROM won the 2004 Sundance Film Festival Jury Award. BayouVoices, a website, blog, and future locative media site, premieres in 2013. Blue's 2011-2012 exhibitions include the UCLA Film and Television Archive's L.A. Rebellion: Creating a New Black Cinema and Refocus: Multicultural Focus, a photography exhibition. Blue is dedicated to evolving the storytellers whose stories invent our future.

The Our Town Southeast Houston Process

The Our Town Southeast Houston Strategic Plan is the product of over a year of research, outreach, case studies, meetings and presentations, and brainstorming sessions, all led by Professor Blue. This section provides an overview of the activities undertaken and deliverables produced during this process.

Initial Preparatory Work – Spring-Summer 2011

Blue spent the months prior to the award and funding of the NEA Our Town grant conducting research into the possibilities for artistic and cultural enhancements to the Park at Palm Center, which had recently been developed. A team of University of Houston students aided her. Research focused not only on best practices for designing parks, but also how architecture can become interactive using technology and digital media, and how youth can become involved in urban planning efforts. The research culminated in a community survey of both adults and schoolchildren regarding how they would like to use and enhance the park. There were three main products of this work:

- Park at Palm Center Survey Report The results of the survey revealed that the community was especially interested in health, wellness, and nutrition.
- Parks Best Practices Report The UH students undertook research into how parks can be designed and programmed to best improve their surrounding communities.
- California Report Blue and a collaborative research group visited California to attend a seminar on youth involvement in urban planning and meet with an expert on interactive architecture. A trip report was produced detailing their experiences.

Our Town Kickoff – Autumn 2011

Upon receiving the Our Town grant funds, preparatory work on the strategic plan and pilot projects began.

- Study area definition Given the scope of Our Town and the myriad of opportunities for artistic and cultural enhancements, Professor Blue and her collaborators decided to enlarge the study area well beyond the immediate Palm Center area to include neighborhoods and streets as far north as the University of Houston, west to Scott Street, and south to Yellowstone Boulevard.
- Formation of committees Three committees were created: the Steering / Stakeholder Committee, New Media and Technology Resources Committee, and the Artists and Design Team. The Steering / Stakeholder Committee primarily comprises representatives from key public agencies that own or operate the spaces where projects might emerge from the strategic plan and whose buy-in would therefore be critical. It also includes four community representatives. The other two committees were advisory groups who generated ideas and resources for the creative aspects of strategic plan formation. The committees included representatives from arts and cultural organizations, designers, technology experts, and architects.
- Brays Bayou tour Blue worked with Kevin Shanley of the SWA Group and the Bayou Preservation Association to

put together a day-long tour of Brays Bayou, highlighting the potential for leveraging natural open space and environmental education.

- Maurice Cox visit and presentations The former mayor of Charlottesville, Virginia, recent NEA design director, and current architecture professor at the University of Virginia, Maurice Cox visited Houston to discuss creative placemaking and how the NEA wants to help transform cities. He participated in a public forum at the Houston Arts Alliance, met separately with the three Our Town committees, and met with Andy Icken, the City of Houston's Director of Development.
- Steering Committee meetings The Steering Committee convened for its first meetings to learn about the Our Town process and express the concerns and desires of its members regarding the improvement of Southeast Houston's public spaces.

Research, Outreach, and Brainstorming – 2012

The Our Town process ramped up significantly in January 2012 as participants delved into various aspects of Southeast Houston that could exert an impact on the strategic plan. Each event presented an opportunity to extend outreach to the community and interested artists and designers who could contribute ideas.

January – April 2012 Listening Sessions

The Our Town initiative held six listening sessions, each reflecting a different topic or perspective of the community. Each session included a panel of community representatives and experts on the designated topic. Topics were selected based on the potential they offered in terms of locations to enhance with arts and cultural projects, perspectives that could inspire projects, or expertise that could guide creative placemaking.

Other January – April 2012 Events

- Robert Miles Kemp presentations The co-author of *Interactive Architecture*, whom Blue and others had visited in California in summer 2011, worked with 33 students in a spring 2012 semester class discussions via monthly Skype calls, and visited Houston to discuss that topic with groups of Our Town participants, designers, and architects. He gave three different presentations, including one open to the public at the offices of Asakura Robinson Company.
- UH Architecture and Graphic Design Studio UH Architecture Professor Patrick Peters and Graphic Design Professor Cheryl Beckett held a joint studio to design an environmentally friendly and aesthetically inspirational demonstration platform (open-air kitchen) and storage shed for the planned community garden adjacent to the Park at Palm Center. An additional class addressing game and website design was held by Professor Sibylle Hagmann, along with Jose Baez-Franceschi, computer scientist and online game developer, and Robert Miles Kemp. The theme of the design and graphics was inspired by the community survey from 2011.
- Core Group During the listening sessions, a group of participants began to emerge who showed an elevated level of commitment to developing and executing the

strategic plan. This group included community members, architects, and designers. They began to meet regularly as weekly subgroup. Their discussions heavily influenced the direction remaining strategic plan development activities.

 NYC trip – Blue and three Our Town participants traveled to New York City to attend a seminar by the Project for Public Spaces, "How to Turn a Place Around."

May 2012 Events

Events held during May 2012 proved most intense and engaging for participants. These events yielded crucial output for determining the direction of the strategic plan.

- Palm Center forum The Palm Center and its owner, Houston Business Development Incorporated (HBDi), hosted a forum to show the work of the UH architecture/ design studio for the community garden and to present facilitate participation in the Collaborative Community Design Initiative led by UH Architecture Professor Susan Rogers and the community garden effort led by UH Professor Patrick Peters.
- Project for Public Spaces (PPS) session Project for Public Spaces' Vice President for Public Buildings and Downtowns Cynthia Nikitin, also director of the Civic Centers Program, held a seminar at Palm Center for community representatives to discuss the PPS version of placemaking and envision possibilities for the Palm Center area. A community survey, modeled on those used by PPS, was conducted in conjunction with this event. It was administered at the event itself and other public locations in the study area. Unfortunately, the quantity and quality of responses were insufficient to make the survey useful.
- Our Town Southeast Houston website A website (http://www.ourtownsoutheasthouston.org) was created to aid outreach and solicit participation in Our Town. This website has now evolved into www.bayouvoices.org.
- Architectural histories Stephanie MacDougal, a Historic Preservation consultant, developed two histories of MacGregor Park and Palm Center (formerly Palms Center). The MacGregor Park history includes a videotaped oral history documenting the memories of former tennis students in the park's Homer T. Ford Tennis center.
- Community celebration and workshop On Saturday May 19, 2012, Our Town's biggest community event was held at Palm Center. It was a public celebration and design charrette. With the help of Social Agency Lab and the Houston chapter of Minority Architects (HNOMA), Our Town consultants and Core Group members organized a multi-pronged participatory experience that included:
- Presentations introducing Our Town and the role of art in placemaking from Spillette Consulting and the Houston Art Alliance
- One-on-one discussions between attendees and event organizers about the study area's past, present, and future, and could point to specific areas referenced on large-scale maps
- Community members' recollections of the Palm Center area from its heyday to the present were recorded on video

- · Real-time social media updates from the event
- Family artifacts shared by community members were scanned
- Spoken word art performances
- Food and nutrition advice was provided by local businesses

Notes from that meeting available upon request.

Additional Activities Include:

- Digital media workshop From May 25-28, 2012, a community celebration and workshop ensued for Jack Yates High School students and Our Town Southeast Houston residents. This event was co-sponsored by the Houston Advanced Research Center (HARC) and the Our Town Southeast Houston Initiative. This three-day workshop was led by Matthew Williams, KQED-TV's educational outreach manager. Activities included digital storytelling, photography, object scanning, and community mapping.
- BayouVoices The digital media workshop was designed to obtain content for BayouVoices, a dual Third Ward and Southeast Houston community blog implemented by one Southeast Houston home-schooled high school student and two Jack Yates High School students under the direction of Krist Bender, HARC technical supervisor. The site premieres in spring 2013 at http://www.bayouvoices.org.
- Brainstorming charrette A May 31, 2012 evening session assembled a group of creative artists, designers, architects, and community members to combine output from the previous events and add their own ideas and concepts to generate placemaking ideas to shape the strategic plan.
- NEA Our Town Southeast Houston website Another website, this time designed in an Enterprise GIS format, is under development as of June 2012. This site has several layers representing all of the master plans and construction activities in progress by various city and county departments. The design will emphasize usability for community members. This effort is co-sponsored by funding from Our Town Southeast Houston, the Third Ward Sustainability Initiatives and The Dawn Project.

Lessons Learned

The Our Town process has made the principal investigator, consultant team, and community leaders aware of a variety of factors and conditions that affected the strategic plan's development and the outlook for future implementation. Carroll Parrott Blue, Steve Spillette, Gwen Fedrick, and Paulette Wagner, four members of our core group, collaborated in composing this list of lessons learned.

1. Inspiration is infectious.

Carroll Parrott Blue, the initiative's principal investigator, has drawn inspiration from her continuing study of best practices in the USA and internationally. She continually cherry picks the best and incorporates this learning immediately into the practice of implementing creative placemaking. She also combines theory and practice rather than allowing one to overshadow the other. She provides opportunities for others to learn and become inspired in by new experiences. Incorporating lifelong learning practices into this important community development work is key to creating new methodologies to overcome the challenges faced by researchers and community leaders.

2. Passion and perseverance are tools for achieving the improbable.

The Project for Public Spaces labels individuals who get things done against all odds as "zealous nuts." Perhaps it is more appropriate to say that Our Town participants have the passionate commitment and relentless drive to achieve the improbable. The approach combines creative thinking with enthusiasm that inspires others. The lesson learned is that passion and relentless drive can change minds. We watched skeptics turn into strong advocates when they realized that achieving a dream for the common good can actually happen when people with diverse skills join together.

3. Relationships are crucial in creating strong resource networks.

In this case, the relationships driven by the common goal of bettering Southeast Houston were more important than money because relationships form the glue that holds people together.

Two University of Houston architecture and art professors have been working together for nearly ten years to create a Design / Build Collaborative. Our Town Southeast Houston organizers utilized them as a resource, and they engaged other colleagues to help inspire 33 of their students in designing and building a solar powered demonstration platform, storage shed, and interactive health, wellness, and gardening signage that function as educational tools both on location and online.

We are working in collaboration with a local high school photography teacher and the Houston Advanced Research Center (HARC), to combine our funds with those from the Houston Endowment, to create a website and blog for youth outreach and participatory content development. Other participants providing guidance to the students include a local journalists, a university technical expert, UH and HARC environmental scientists, the City of Houston digital inclusion director, and the Houston Public Library public outreach and social media director.

It is critical to continue developing the relationship with Houston Business Development, Inc. (HBDi) as a major partner in our current and future efforts. The principal organizers of this effort will encourage Marlon Mitchell, HBDi's executive director, to send at least one additional board member to our meetings and events and develop a collaborative effort in order to form a symbiotic partnership that increases success for their business development plans and the initiative's community development efforts. Churches need to be approached one at a time. Gwen Fedrick, the community and area business liaison, spent time trying to develop relationships with three pastors in the area. The goal was to solicit their leadership in engaging church members and assist the initiative in gaining access to other pastors and churches with their endorsement. However, she was not able to clearly communicate the benefits they would receive from the Our Town initiative during the visioning process.

All three K-12 schools in the area need incentives to keep them involved and to maintain our credibility with them. What can we offer them in exchange for what we NEED from them?

4. Building partnerships between people with diverse skills creates symbioses.

It takes many different levels of engagement to create substantive and permanent change. We encourage participation by incorporating their best resources into the initiative's growth and expansion.

Wanda Adams, a City of Houston City Council member, has agreed to introduce her free food giveaway program as part of our farmers' market concept. A landscape architect has agreed to resource his relationship with city employees to clean up and beautify a creek running through the area. An urban planner working on a neighboring area is considering possibilities for sharing work and resources in Southeast Houston. The newly formed Community Leadership Group, the Houston Arts Alliance Civic Art & Design director, the Social Agency Lab, the Houston Chapter of the National Organization of Minority Architects (HNOMA), and the Project for Public Spaces donated people, planning, and time to the innovative success of our community charrette.

5. Respecting the unique cultures of each community setting generates support.

Buy-in comes from recognizing and honoring the importance of each community's character. We used one survey (not enough!) to elucidate what people thought was important to maintain in their community. We have asked community leaders to form a leadership council to continue incorporating the creative placemaking practices as one more useful tool in their community development practices.

6. New practices can emerge from collaborating with existing programs.

Non-financial resources are equally critical to fostering positive change through creative placemaking. We are seeking resources from the City of Houston, Texas Southern University, and other University of Houston people and their programs to work with the Our Town Southeast Houston initiative. Information and assistance drawn from these programs will strengthen the knowledge, skills, and abilities of the Community Leadership Group.

7. Art is more than statues and public displays. We are now more aware that design, architecture,

landscape architecture, urban planning, performance art (the strength of MetaFour spoken words poets), food, community gardens, nature enhanced by humans, and bike/hike trails can all play valuable roles in expressing the cultural character of place.

8. Art is an innovative community development tool. Blue has a personal research initiative to learn how to use art creation as an innovative community development tool. Examples include:

 a) Create a citizen-friendly useful community map for daily access and general use in communities and for specific use in community development.

Blue's research examines examples and methods of designing diverse and massive data into "a collective or multi-level map that can render new images and practices of economies and social relations, destabilize centered and exclusionary representations of the socioeconomic variables, construct new visions of collective struggle and alternative worlds, visualize health and well being, and layer different facilities displayed according to the user's interests. These can include cycle paths, wheelchair accessible entrances, public art, bus routes, other culturally relevant information."

Blue is searching for new ways to conceptualize the dynamics, structure, and character of a community by analyzing the digital stories and oral histories that its residents generate. She wants to map the dynamic areas that comprise the community to tell a different story about the people and places that shape it.

b) Provide educational games for elementary age school children.

Blue and other UH professors worked with Robert Miles Kemp, an interactive architect who Skyped into the classroom, and Jose Baez-Franceschi, a computer programmer who taught game design spanning several class sessions.

c) Provide online website access and outdoor QR coding to provide a continuing stream of new information.

Blue is very thankful that UH professors Patrick Peters, Cheryl Beckett, and Sybille Hagmann along with advisors Robert Miles Kemp, Jose Baez- Franceschi, and Krist Bender provided the technical expertise for these achievements.

9. Fear of change creates resistance.

Naysayers represented varying perspectives, all of which indicated fear of change. Some people seemed determined to destroy our efforts in a counter belief that the status quo needs to rule, that change upsets what works at present, and therefore things must always stay the same. However, creative placemaking is only one level of transition for this community. Latinos are moving into the area and reshaping how it will look 10 years from now. Some developers surveying the location are perceived as adversaries who are gentrifying the community. Some view these changes with trepidation.

Some current residents are resentful and do not want to incorporate these demographic changes. Some politicians want to continue leadership with the voting base currently in residence. Some community leaders in power do not want to consider new ideas that threaten their power base. We have been warned by others who have been burned by this "scorched earth" quality of politics that nothing will change because no one in power wants a change. We have encountered these forces. Allies in key leadership positions are extremely helpful as we continue to address this challenge. Given that we sometimes found allies in surprising places, we learned to share our plans with everyone.

10. Do not assume unity or that all participants want the same outcome.

Just because a geographic area is labeled as a "community" does not mean that its constituents share the same opinions and commitment to change, even among residents and stakeholders of common age and/or ethnicity. Some community residents want improvements to spur an increase in property value so that they can sell and secure a profit, while others want improvements to stabilize the area so that they can remain in vital residential communities, and still others are suspicious of the public sector's (e.g., METRO's) interest in their area.

This means community initiatives have to cast a wide net and sift to find the community members who generate the most compelling ideas, have the most respect for differences, and are willing to accept the burden of commitment. Ultimately, with hard work, the community will respond positively, or at least not break the process down, when they see a group of citizens behaving at least as altruistically as in their own interest.

11. Be inwardly and outwardly committed to a community engagement process.

In a community that sometimes feels it is not sufficiently consulted before the "powers that be" make changes to their environment, it is important to put a good faith effort toward involving and listening to community members and stakeholders.

Of course, this is part of Our Town's mission. In addition, we found that it is important for community residents to understand that a legitimate engagement process was occurring. This reputational factor gave us credibility that we might not have otherwise.

In retrospect, more face-to-face time at civic association meetings to engage residents in imagining what their community could become could have served as a catalyst for engagement and drawn more attendees to the charrette. However, Gwen Fedrick, the initiative's community and area business liaison, was timid about making promises and could not articulate the vision prior to the charrette. The community could not imagine being empowered, and she did not want to make promises that may not have been fulfilled.

Moving forward, it is critical to increase visibility among civic associations and to provide monthly reports about our progress through their presidents and email lists. We also plan to work with schools to involve more Latinos.

12. Continuous communication is important in creating momentum.

Meeting face-to-face with "strangers" without a website, business card, or other leave-behind collateral diminished our outreach efforts. Without a branded identity, we were not effective at involving businesses in the area and the general public apart from those involved in civic clubs. Young people use social media to communicate. We needed to employ more of those channels along with a vibrant and dynamic website.

The four-page summary is an excellent tool to leave behind to communicate the desires expressed by the community. Decreasing it to one 5x7 card-stock, two-sided document with renderings, a few words, the website address, Facebook link, and QR codes in the Park at Palm Center's Community Garden help business owners and the community at large understand our philosophy and goals.

With limited outreach staff and collateral, we were unable to communicate with the community on at least eight occasions. Moving forward, we will need a webmaster, perhaps a student who gets class credit and/or a stipend.

13. Young people want projects and tasks to do, not more meetings to attend.

On crucial missing link was a young adult advocate/ champion to connect with other young adults early on. As the process evolved, we identified possible candidates under 40 who could commit to engaging other young adults/parents/families.

This will be addressed somewhat during the fall 2012 project/pilot event, for which we plan to solicit volunteers from community groups for specific roles. An evening farmers' market and bike ride are planned, which will likely appeal to more families. The evening market is a growing trend nationally, especially in engaging young people.

It is possible to have too many meetings. However, the upside/value to a number of meetings is that participants are fully engaged, knowledgeable about the process, and committed to realizing goals.

14. Clarity will be key in installing new leaders and cultivating leadership roles.

Our team of three (Carroll Blue, Steve Spillette, and Gwen Fedrick) have concluded that we were not good enough, wise enough, or strong enough on our own to do everything needed to fulfill all the goals of the Our Town Southeast Houston Arts Initiative. As a result, we are now planning our team's transition to a newly formed community leadership team. This community leadership team includes Paulette Wagner, Preston Roe, Roland Cotton, and Wilbert Taylor. The final two months of grant funding focused on transition, i.e., passing the torch to this community leadership team to lead the initiative after August 31, 2012.

During this process, the role of the leadership team must be clearly delineated and fully agreed upon by all. If this is not achieved, the team members will be working at cross purposes.

15. Success is based on expectations being clearly defined.

Participants need to understand the major goals of the operation, the process to be followed, and the time frame involved in securing the aforementioned goals. The individual responsibilities of participants will be defined by their current roles. For instance, public/private sector business people can contribute finance revitalization strategies, while residents can promote and pursue cultural improvement goals. It will be important to identify measures of success in accomplishing short and long-term goals. If possible, this information will be shared at the outset with the understanding that flexibility is an integral part of the operation.

Accomplishments: Creating a New Vision

The Southeast Houston community planning process that was facilitated by the Our Town grant did more than generate ideas for art, create one art installation, and bring the community together. It allowed the community to envision a new future of positive changes to not only the physical landscape but also the organizational, financial, and wellness capacity of the area. The community emerged from the process with a new sense of what it could accomplish through its own proactive energy and through partnering with appropriate agencies and organizations.

Leveraging Intellectual and Artistic Resources

One of the community's key accomplishments was the expansion of the resources that could be devoted to its planning effort through developing relationships with people and organizations who could contribute resources – whether they be knowledge, creativity, personal connections, funding, or sheer labor – well beyond what the NEA grant provided. In all, it is estimated that the \$100,000 from NEA leveraged approximately \$275,000 worth of other resources during the course of the effort.

Time Commitments

Reaching out in a trustworthy, amiable, and polite manner produced tremendous time commitments from a variety of people and organizations. These ranged from City of Houston officials who agreed to attend and participate on committees and in meetings, to civic club and other community leaders who attended listening sessions and workshops, to consultants who contributed many hours of time above and beyond any paid fees – if they were contracted for any fees at all. A shared belief that the process would create positive outcomes for all parties, reinforced by the sincerity of the leaders of the initiative, appeared to be a strong motivation for people to donate their time and brainpower. In the end, tens of thousands of dollars worth of donated, uncompensated professional time (and products such as brochures, flyers, maps, and graphics) plus the priceless work done by community members made the initiative work.

Pulling in Educational Resources

The community also learned about and took advantage of existing educational institutions and organizations, including the University of Houston, Texas Southern University, and the Houston chapter of the National Organization of Minority Architects, whose mission to advance the capabilities of their students or members can dovetail with the activities of Southeast Houston community leaders. The relationships with such organizations created during Our Town will hopefully be ongoing, allowing the community to access such resources as new issues and initiatives come up.

Creating Art

Both the community and Blue were fortunate to be involved in the Our Town effort and be able to demonstrate the creative and artistic resources available to them from both within Southeast Houston and throughout the region. The University of Houston's programs in architecture and graphic design were able to integrate art with functionality to provide a significant statement of cultural expression in a project to be installed in the planned community garden. Other artists will be involved to generate physical and/or digital virtual art associated with the Park at Palm Center and its programming. Through Our Town, the community was able to show that art can be something inspired by their values, not something that is forced upon them by the wishes of others.

Identifying the Core Concepts

One of the great accomplishments of the Our Town process was that its strategic vision truly represented the values and aspirations of the stakeholders. All of its concepts were physical or organizational manifestations of those values and aspirations.

Guiding Principles

As the participants in Our Town convened to develop the framework for the strategic plan and reviewed the output work completed to date, they identified three main principles that would guide the plan's development. These principles emerged directly from the messages provided by community residents and interested planners, architects, designers, and artists.

Personal and environmental health, wellness, and nutrition The 2011 Park at Palm Center survey identified health, wellness, and nutrition as the most desired educational topic that could be related to park enhancements. The input received during the Our Town process indicated a similar level of interest.

Upon examining the assets of the Our Town study area, participants noted a number of destinations and opportunities for promoting personal health. These include:

- · Three parks for outdoor physical activities
- A future community garden next to the Park at Palm Center, an existing garden for students at Peck Elementary, and a garden associated with the Shrine of the Black Madonna along MLK Blvd
- The new Houston Texans YMCA
- A library that will provide a new space for people to seek mental wellness
- Three elementary schools and a middle school that not only educate youth, but also improve their overall wellness
- A locally owned, independent health food store

As urban residents increasingly emphasize personal health, they have become more aware of the connection between environmental health and personal health. The study area offers two significant opportunities to interact with the natural environment – Brays Bayou and Kuhlman Gully. The addition of the METRORail transit investment also promotes the concept of alternative transportation to benefit the environment.

Urban Connectivity

Not only does the METRORail investment highlight potential environmental benefits, it also puts the connectivity of study area destinations at the forefront. One limitation of the light rail line, however, is that the stations are widely spaced, and portions of the study area to the south and southwest along Martin Luther King Boulevard and Scott Street are far from the walkable station areas and distant from many of the area's other assets.

Given the area's existing assets and the significant public and institutional investments that are relatively proximate yet separated, the idea of connectivity emerged as a popular theme for organizing the study area. The emphasis is on improving walking, biking, transit, and virtual connectivity as opposed to connectivity for cars, which already exists. The objectives and potential benefits of connectivity are:

- Linking residential areas south of Griggs to the Palm Center area
- Connecting the Park at Palm Center, Palm Center, Houston Texans YMCA, and new library along Griggs to create a unified core activity center
- Providing expanded mobility and access to transit along the stretch between the MacGregor Park and Palm Center METRORail stations
- · Enhancing access to schools on MLK
- Assisting residents throughout the study area in accessing park spaces
- Tying the various communities and civic associations together through art, interactive media, and culture

Empowering Community Organizations Through Design

Our Town represents a deliberate effort to unite design and architecture-oriented professionals with community residents and stakeholders to jointly create better designed public spaces. Over time, the community representatives will become design savvy, and this knowledge will become institutionalized in an organization that can advocate for improved design that facilitates placemaking. While the plan initially covers the entire study area, it will define a series of individual projects over the coming years that will foster a strong sense of design among community representatives and increase their comfort and expertise in other crucial areas needed for implementation – partnering, participation, recruitment, fundraising, etc. Each segment of connectivity facilitates the organization's opportunity to:

- Guide physical planning through interaction and knowledge exchange with artists and designers
- Develop community-generated content to be showcased in art, interactive elements, and social media
- Create spaces that can function as forums to host community events and programming

The Big Idea: Healthy Connectivity

Using these guiding principles, Our Town participants created the central concept for creative placemaking in Southeast Houston Healthy Connectivity. People living in, working in, or visiting Southeast Houston will be able to easily access and experience personal and environmental health, wellness, and nutrition without having to drive a car.

Cultivating a New Organization

One significant challenge to implementation of the strategic plan will be developing the organizational capacity to see it through – keeping its concepts and resulting projects on the community's mind, seeking resources and expertise to develop and refine plans, and finding the means and power to bring projects to fruition. Our Town participants were conscious of this need, and those who committed to the proposition that the strategic plan would aid in the positive transformation of the area began to also commit their time and effort to creating a working organization to lead implementation.

A group of diverse community members, along with professional contributors that each provide a unique set of creative and technical expertise, emerged as a dedicated infant organization that was willing to meet weekly at the early hour of 7:00 a.m. at Palm Center, helping to shepherd the initiative to its culminating events. As the Our Town process grew to a close and the resulting strategic plan began to be circulated both within the community and to higher level interests, this group set about developing themselves into a more formal organization that would work to achieve initial successes and build credibility with those whose blessing and resources would be needed for successful plan implementation.

Creating Visibility and Building Relationships

Achieving initial successes and conducting itself in a professional but open manner should lead to the result of the new organization becoming a significant voice for the community and a trusted partner for both the community at large and its stakeholders and other organizations and public agencies. Ultimately, the organization will gain repute for its commitment to implementing the strategic plan and being the "go-to" group for Southeast Houston when issues of public space, cultural programming, and major infrastructure arise in the area. Furthermore, when creative proposals by others in the region or even nationally need local partners to bring input and provide forums for exposure, the new organization could become known as an effective, sophisticated, and open-minded group which to contact.

The Southeast Houston Strategic Plan

After over 12 months of research, outreach, relationship building, project development and ideas, the Our Town's Southeast Houston Arts Initiative produced a concept plan for a creative placemaking strategy. This strategy capitalizes on the unique opportunities for creative placemaking afforded by the major institutional and public investments in the area (recent, ongoing, and upcoming) highlighted during the listening sessions. It receives inspiration from the community values and concerns illustrated by the results of the 2011 Park at Palm Center survey as well as the findings from the myriad of community interaction events and media that occurred during the first half of 2012. In particular, the small group of architects, designers, and planners involved in the effort brought key ideas that helped structure the plan. The resulting strategy can become something that the community could use to leverage investments already underway to develop a distinct and strong sense of place that will express itself physically, socially, and artistically.

Short Term Initiatives

Healthy connectivity will be expressed through a variety of projects and concepts within the study area that form the basis for future projects.

Three-Park Pathway

The projects that emerge from the Our Town strategy over the years will be organized and integrated into a new bike/ hike pathway through the study area – a pathway that is as virtual as it is physical. This pathway will connect three public parks and a series of other destinations that will improve personal and environmental wellness.

This pathway will provide:

 A healthy, safe, and pleasant physical experience The community will be able to explore Southeast Houston's assets and improve human health by biking or walking on

protected, aesthetically attractive trails rich with sensory stimuli.

A boost to neighborhood mobility

Residents and visitors will have improved transportation access to the business and institutional destinations along the pathway, including amenities like the three parks. In addition, the pathway will improve and extend access to the new METRORail stations, which are spaced beyond standard walking distance. Bicycles will be allowed on the rail cars during non-peak hours, so the bikeway will extend the system's reach for transit patrons. Bike share locations near light rail stations are a possible option for those who do not have their own bicycle. An interactive, fun, educational, evolving, mentally stimulating experience

Specific locations will feature both physical and virtual art/ cultural expression installations via portals to coordinated digital and online media, including online or virtual games that encourage physical visits.

• A segment-by-segment, location-bylocation implementation

The pathway does not have to all be completed at once. Incremental projects of will facilitate the growth and maturation of a community-based organization by sharpening its design and project management expertise, increasing community credibility with each cycle of outreach and success, and widening the participation base with each project. Each segment will evince a different character to foster a wide variety of experiences.

Palm Center Node: Park, Garden, and Programming

The segment from the Park at Palm Center and its adjacent planned community garden to the site for the new library at Martin Luther King Boulevard and Griggs Road contains an elevated richness of existing and future health, wellness, and nutrition opportunities, and offers numerous opportunities to integrate public art and cultural programming.

This special node on the pathway represents a location for several potential creative placemaking projects, both temporary and permanent in nature. The assets that could be involved include:

- · Park at Palm Center
- · Community garden
- · Palm Center buildings unoccupied interior spaces
- · Palm Center small business incubator
- Palm Center government and non profit tenants
- Palm Center parking lot (outdoor activity space)
- Beekman Road right of way (outdoor activity space)
- METRORail Palm Center station
- Houston Texans YMCA
- New Young library building on Martin Luther King Boulevard and Griggs Road
- Planned public art installation, METRO property northeast corner of Martin Luther King at Griggs

This concentration of assets deserves a special "healthy connectivity" treatment to unite the area and make it a unique and desirable destination. Numerous concepts have been generated for this key location, including some that are already underway:

Demonstration platform and storage shed

A partnership between Our Town and two University of Houston professors, Patrick Peters in architecture and Cheryl Beckett in graphic design, produced a remarkable collaborative effort implemented by their respective students to design and construct a demonstration platform (outdoor kitchen) and storage shed for the community garden. This project illustrates the objectives of Our Town exceptionally well by creating a distinctive place through architecture, art, and associated cultural programming. This project will:

- Promote health and nutrition by giving garden participants and spectators hands-on experience preparing and cooking the garden's produce
- Use art and design to further support health and nutrition by presenting distinctive architecture and associated graphics on and around the installation. The graphics will depict topics such as produce seasonality, nutritional value, and preparation tips.
- Support environmental health by incorporating solar panels and rainwater collection in the design
- Extend the message of the physical location through associated online games developed by students under the direction of a University of Houston technical expert. These games will be accessed via QR codes on site and will be aimed at young children to help educate them on nutritional guidelines. This interactive element will create other connections through the Internet and social media to update the public on garden activities.

The demonstration platform is slated for installation in the garden area by early 2013.

Harvest Festival: A Temporary Bike Lane and Farmer's Market

The community leaders from Our Town are working with the City of Houston and HBDi (owners of Palm Center) to create a Harvest Festival, a family-friendly event that will demonstrate a temporary bike lane installation in conjunction with an event to promote personal wellness and access to healthy foods. This event will show how a well-designed off-street bike lane in front of Palm Center can improve the public space, provide improved connectivity to the adjacent METRORail Palm Center station, and create a forum for community activities and expression in what is currently an inert parking lot. Specific efforts will be made to:

- Simulate a well-landscaped, safe, comfortable, and aesthetically pleasing bike lane/sidewalk
- Incorporate art and interactive media elements to showcase community-generated content and "live stream" the event to the Internet and social media users
- Highlight fresh foods and local artisanal products by holding a farmers' and arts/crafts market
- Assist small businesses in the market by connecting them with the work of HBDi, whose mission it is to assist such enterprises
- Involve the proximal Young library and YMCA to increase exposure for their health and self-improvement offerings
- Seek uses for vacant spaces structural elements of the Palm Center building that involve arts and culture
- Make the event fun for children, perhaps by closing Beekman Road to create an outdoor play space

These elements, though temporary for this event, could provide the foundation for permanent capital improvements (building a real bike lane segment of the Healthy Connectivity Pathway) and regular programming (a farmers' market in the parking lot). This event is planned for early autumn 2012.

Other Near Term Strategic Plan Initiatives

Our Town participants are pursuing other small-scale initiatives along with these major early projects, including:

- A "landscape intervention" where vacant sites and along Martin Luther King Boulevard and Griggs will be cleaned up and planted with seasonal, low-maintenance landscaping and flowers to temporarily beautify this segment of the healthy connectivity pathway. Potential locations include Kuhlman Gully and the now-vacant future Young library site.
- A tree planting event in MacGregor Park will help restore tree cover lost to the 2011 drought
- An online media and oral history site called "BayouVoices" has been created using the energy and resources of the Houston Advanced Research Center and The Dawn Project to engage local high school and home schooled students and their teachers. View this site at: http://www.bayouvoices.org.
- A summer 2012 workshop, sponsored by the Houston chapter of the National Organization of Minority Architects and Asakura Robinson landscape architecture firm engaged children and teens in urban design and architecture projects for the Palm Center and Park at Palm Center area in conjunction with the Houston Texans YMCA.
- A GIS (geographic information systems) comprehensive database will be implemented to enable mapping that can serve as a planning tool for civic-based employees, such as TIRZ-7, Greater Southeast Houston Management District, urban planners, and public policy professionals.

Long Term Project and Organizational Objectives

While this strategic plan defines substantial projects and activities for 2012-2013, the vision spans a multi-year, even multi-decade period. Thus the objectives of the plan include not only physical and virtual placemaking transformation, but also entails developing a self-sustaining community-based organization with the capacity to move projects forward over a longer period.

Segment-by-Segment Implementation

The Healthy Connectivity Pathway covers over three miles with varying physical and urban environments along its route. Each segment of the trail will require different physical, organizational, political, and funding approaches. It will take many years to implement all the segments.

South Study Area Neighborhoods – Nelson (Yellowstone) Park to Park at Palm Center

This long segment of the bikeway, on Yellowstone Boulevard and Beekman Road, weaves through residential neighborhoods and crosses three thoroughfares – Scott Street, Cullen Boulevard, and Martin Luther King Boulevard. Portions of the route along Yellowstone are already assigned as a bicycle route by the City of Houston, though there is no separate bicycle lane.

Some considerations for implementation in this section include:

 Outreach with local civic clubs representing the adjacent neighborhoods

- Coordinating with the City of Houston on right of way constraints and upcoming drainage/street projects on Scott and Cullen
- Producing artistic and aesthetic enhancements to the pathway
- Developing an online pathway counterpart that involves civic clubs, businesses, schools, and City of Houston parks
- Adding a bike lane on the segment of MLK between Griggs and Yellowstone where the rail line will not be constructed. Although it bypasses the park, it still contributes to health and wellness in the area

Palm Center area segment

As described above, this is a core segment of the pathway with many potential placemaking measures. When permanent improvements and programming are eventually implemented, many factors will come into play:

- Coordination with HBDi, the Houston Texans YMCA, and the City of Houston Public Works and Engineering Department to develop an off-street bike/pedestrian pathway along the front of the Palm Center property with associated landscaping
- Investigating the location of a bike share station near the METRORail station
- Working with the Greater Southeast Management District, City of Houston Parks and Recreation Department, and local political leadership to create artistic and cultural programming for spaces within the Park at Palm Center
- Collaboration with the Houston Texans YMCA, health and wellness organizations, urban gardening organizations, nearby schools, and the county government offices located in Palm Center to create programming for the parking lot area during non-intrusive hours
- Dialogue with METRO to investigate how physical and digital media and art installed on and around the Palm Center light rail station can improve the transit experience and better connect transit users with surrounding destinations
- Coordination with the Houston Public Library to enhance the new library site with interactive art and media and connect these elements with the library's resources and programming

Martin Luther King Boulevard Segment

This segment presents a special physical challenge for the pathway due to the constrained public right of way, which is being filled with the light rail guide way, roadway lanes, and a public sidewalk that is not wide enough to reasonably accommodate both pedestrians and cyclists. But this challenge does not diminish the importance of this segment, which includes Peck Elementary School, KIPP Liberation College Prep/KIPP PEACE Elementary, the new Young library site, Kuhlman Gully, and MacGregor Park as well as its associated METRORail station. METRORail has also constructed three new signalized pedestrian crossings in this segment. Some action items that the Our Town organization will need to address include:

 Dialogue and analysis with the City of Houston Public Works Department and possibly METRO to investigate the physical parameters and possibilities for implementing a safe bikeway in the constrained right of way

- Building a relationship with Peck Elementary and KIPP to create content for artistic and cultural enhancements along this pathway segment and educate the community on safe mobility between the new library and MacGregor Park METRORail station
- Invitation to adjacent civic clubs and churches to explore possibilities for "adopt a block" enhancement and maintenance of right of way improvements such as art and landscaping
- Working with civic clubs, Public Works and Engineering, and City Parks and Recreation to investigate potential cleanup and maintenance of Kuhlman Gully

MacGregor Park – Brays Bayou Segment

This is a special piece of the pathway, since it lies adjacent to and within a major public park and connects to Brays Bayou. It also links the pathway to the University of Houston. There are two METRORail stations in this segment. The Brays Bayou channel would link the pathway and the greater city through the Bayou Greenway trail system being developed by the City, the Harris County Flood Control District, and the Houston Parks Board.

- Working closely with City of Houston Parks and Recreation, the Flood Control District, and the Houston Parks Board to create an understanding of the physical possibilities for how the Healthy Connectivity pathway can connect to and integrate with the Bayou Greenways improvements
- Involving the Friends of MacGregor Park to see how desires for park improvements can be pushed forward through the Our Town Strategic Plan
- Coordinating with METRO to maximize utility of and access to the METRORail stations
- Approaching the University of Houston to integrate its adjacent properties into the Healthy Connectivity improvements and leverage its resources to develop and implement projects

Growth in Organizational Capacity and Opportunities for Wider Involvement

While implementing physical and art enhancements are a key component of the strategic plan, equally important in the long term is the development of a communitybased organization that grows its capacity to develop and implement these enhancements at an ever-larger scale. Fortunately, the Our Town process has produced a core group of community members who are willing to commit the time and effort requires to effectively implement the placemaking strategy. Establishing this organization as a formal entity will be important for grant applications, establishing legitimacy within the community, negotiating with public agencies, and providing continuity through political and demographic changes in Southeast Houston over time.

Transitioning to a Community-led Organization

To date, several community members have emerged as the imminent future leaders of the Our Town process. These people have been involved in the community through civic clubs and churches. The immediate task for Our Town is to use the short-term projects and activities to transition the effort from the current leadership, Carroll Blue and consultants, to community leadership with guidance from the current group. This is already in progress. As of October 2012, 2012, the group named itself the Southeast Houston Transformation Alliance (SEHTA) and is seeking non profit status. For example, after completing an application for LISC technical support, SEHTA is using the application's reward of \$5,000 funding to plan and execute an all day cleanup activity that involves all of the area's civic clubs.

Building Capacity Over Time

The strategic plan, during the near-term smaller projects and the long-term segment-by-segment implementation, provides a graduated framework for increasing organizational capacity. Lessons learned from other non profit organizations show that much can be accomplished initially with a small group of committed volunteers. As the organization formalizes, it will need a large paid staff. It is also crucial to cultivate volunteers who can (1) tap into creative energy to produce new ideas, (2) organize and coordinate the logistics of projects, and (3) raise funds and other resources. The community members can acquire these capabilities in the context of the smaller projects, such as the temporary bike lane and healthy food festival planned for the Palm Center. In the near future, it will become necessary to formalize the organization by filing for 501(c)(3) status in order to have standing as a financial entity when applying for grants or fundraising.

Create Partnerships to Add Expertise and Resources

Thus far, the Our Town initiative has engaged a strong array of partners who contribute different types of specialized knowledge and creativity. This will remain essential as implementation of the strategic plan faces thornier technical, design and maintenance issues. Moreover, limitations in proprietary financial resources necessitates finding sources of funding, which will require the assistance and endorsements of other more established, high-profile organizations. The Our Town organization should reap benefits from relationships with public agencies that it has already developed through its Steering/Stakeholder Committee. These collaborators and their roles include the following:

- Planning, design and architecture University of Houston programs in architecture, graphic design, and the Collaborative Community Design Initiative; Texas Southern University programs in urban planning and transportation; Houston chapter of the National Organization of Minority Architects; National Park Service; Project for Public Spaces (PPS); Social Agency Lab
- Interactive media and digital connections Houston Advanced Research Center (HARC); City of Houston digital inclusion program
- Health, wellness, and nutrition programming Houston Texans YMCA; community garden and farmers' market organizations
- Enhancing public rights of way and facilities City of Houston Public Works and Engineering, Bikeways Program, Parks and Recreation, Mayor's Office; Harris County Flood Control District; METRO; Houston Parks

Board; Greater Southeast Management District; Greater OST/Almeda Corridors Redevelopment Authority (TIRZ 7); Keep Houston Beautiful; Houston Arts Alliance

- Widening community support and participation churches; Peck Elementary, KIPP, Yates High School, and other schools; Local Initiative Support Corporation (LISC); OST Community Partnership; civic clubs; area corporations
- Arts and creative resources Houston Arts Alliance; arts and design programs at local universities; arts programs at local primary and secondary schools

Addressing Gaps in Participation

- Churches
- Youth
- Latinos
- Renters

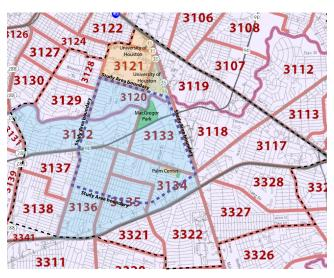


SOUTHEAST HOUSTON DEMOGRAPHICS

All statistics refer to the Census tracts within black dashed line on accompanying Census tract map. "Core Census tracts" are those filled in blue, corresponding most closely to the Study Area.

Population, Ethnicity, and Age

The total population in the Southeast Houston Census tracts has grown since 2010. In terms of ethnicity, persons identifying as Black (non-Hispanic) constitute approximately one half the population. The Black population has declined slightly since 2000. The Hispanic population has been gaining, accounting for most of the total population growth. Hispanics now constitute about 40% of the total. Other ethnicities accounted for less than 10% of the population in 2010.



DEMOGRAPHICS OF SOUTHEAST HOUSTON		2000		2010		
Ethnicity / Race	Number	Share	Number	Share	Change	
Black	34,632	54.6%	32,924	50.7%	(1,708)	
Hispanic or Latino	23,179	36.6%	25,962	39.9%	2,783	
White	3,873	6.1%	3,987	6.1%	114	
Asian	76	0.1%	1,379	2.1%	1,303	
Native American / Alaskan	1,050	1.7%	108	0.2%	(943)	
Hawaiian / Pacific Islander	20	0.0%	17	0.0%	(3)	
Other	58	0.1%	160	0.2%	102	
Two or more races non-Hispanic	484	0.8%	450	0.7%	(34)	
TOTAL	63,372	100.0%	64,987	100.0%	3,323	

Source: Census 2000, Census 2010, and Spillette Consulting

The area is notable for including the University of Houston. Although many students commute to the school from elsewhere, enough live on and around campus to make up a significant portion of the population. Examining ethnicity across age groups, an intriguing pattern is how Hispanics are the largest ethnic group among children and young adults (not including college age persons), while Blacks dominate in older age groups.

			AGE GROUPS											
	То	tal	0-	17	18-	-24	25	-39	40	-54	55	-69	7	0+
Ethnicity / Race	Number	Share	Number	Share	Number	Share	Number	Share	Number	Share	Number	Share	Number	Share
Black	32,924	50.7%	7,279	43.7%	5,929	46.0%	5,171	41.7%	5,929	54.7%	4,972	65.8%	3,650	78.0%
Hispanic or Latino	25,962	39.9%	8,925	53.6%	3,951	30.7%	6,142	49.6%	4,288	39.6%	2,003	26.5%	653	13.9%
White	3,987	6.1%	241	1.4%	1,895	14.7%	637	5.1%	441	4.1%	453	6.0%	320	6.8%
Asian	1,379	2.1%	43	0.3%	882	6.8%	299	2.4%	79	0.7%	52	0.7%	24	0.5%
Native American / Alaskan	108	0.2%	20	0.1%	30	0.2%	20	0.2%	18	0.2%	18	0.2%	2	0.0%
Hawaiian / Pacific Islander	17	0.0%	-	0.0%	4	0.0%	4	0.0%	9	0.1%	-	0.0%	-	0.0%
Other	160	0.2%	23	0.1%	70	0.5%	37	0.3%	9	0.1%	10	0.1%	11	0.2%
Two or more races non-Hispanic	450	0.7%	119	0.7%	117	0.9%	83	0.7%	66	0.6%	43	0.6%	22	5
TOTAL	64,987	100.0%	16,650	100.0%	12,878	100.0%	12,393	100.0%	10,833	100.0%	7,551	100.0%	4,682	100.0%

Source: Census 2010 and Spillette Consulting

Owners and Renters

Just over half of occupied housing units in the Southeast Houston Census tracts are renter households. Over half of the owneroccupied households have a mortgage or home loan. A higher proportion of the Black population lives in renter households than Hispanic households. An examination of tenure by age of householder (statistics not shown here), however, finds that for both Blacks and Hispanics, households headed by older persons were more likely to be owneroccupied. Blacks age 65 and older account for 29% of all owner-occupied households. Within Core Census Tracts, renter and owner households are split nearly 50/50. Blacks, especially those who are older, constitute a much larger share of both owner- and renter-occupied households than in the larger analysis area. Black householders age 65 and older account for approximately 40% of all owner-occupied households in the Core Census Tracts.

	POPULATION IN OCCUPIED HOUSEHOLDS								
		Owner-0 with Me	Occupied ortgage	Owner-Occupied Free and Clear		Renter-Occupie			
Ethnicity / Race	Total	Number	Share	Number	Share	Number	Share		
Hispanic or Latino	25,162	7,821	31.1%	5,504	21.9%	11,837	47.0%		
White	15,209	5,015	33.0%	3,599	23.7%	6,595	43.4%		
Black	30,668	6,802	22.2%	7,164	23.4%	16,702	54.5%		
Asian	604	67	11.1%	75	12.4%	462	76.5%		
Native American / Alaskan	343	99	28.9%	48	14.0%	196	57.1%		
Hawaiian / Pacific Islander	12	-	0.0%	-	0.0%	12	100.0%		
Other	10,657	2,942	27.6%	2,172	20.4%	5,543	52.0%		
Two or more races non-Hispanic	1,620	427	26.4%	353	21.8%	840	51.9%		
TOTAL	59,113	15,352	26.0%	13,411	22.7%	30,350	51.3%		

*Hispanic may be of any race and hence is counted separately in this table. Source: Census 2010 and Spillette Consulting

CORE CENSUS TRACTS	25-44	45-64	65+	Other Age Groups	Total All Ages
Ethnicity of Households	Total	Number	Share	Number	Share
Share of	Owner-Occ	upied Hous	eholds		
Black	11.6%	28.9%	40.3%	0.4%	81.2%
White	3.3%	4.8%	2.4%	0.3%	10.9%
Hispanic	4.5%	5.2%	1.0%	0.3%	11.0%
Total All Occupied Households	18.0%	37.4%	43.6%	1.0%	100.0%
Share of	Renter-Occ	upied Hous	eholds		
Black	24.9%	26.9%	10.3%	11.1%	73.3%
White	4.4%	1.9%	0.7%	7.3%	14.4%
Hispanic	5.5%	2.3%	0.4%	2.8%	11.1%
Total All Occupied Households	34.7%	30.7%	11.5%	23.1%	100.0%

Source: Census 2010 and Spillette Consulting

Household Income

Lower-income households earning less than \$20,000 per year constitute a large share of total households in both the greater analysis area (black dashed line on map, p25) and the Core Census Tracts (blue filled). Black-headed households have the largest share in the lowest bracket, though within the Core Census Tracts this is less of the case than in the greater analysis area. There is also a greater share of high-income Black households in the Core Census Tracts.

Ethnicity / Race	Less than \$20,000	\$20,000- \$39,999	\$40,000- \$59,999	\$60,000- \$99,999	More than \$100,000	Total			
Number of Households									
Black	5,600	2,952	1,745	1,747	1,005	13,049			
White non-Hispanic	329	249	163	247	158	1,146			
Asian	94	126	57	6	13	296			
Hispanic*	1,369	2,403	1,153	1,128	241	6,294			
Total All Ethnicities	7,402	5,761	3,118	3,128	1,432	20,841			
Sha	re of House	holds for E	ach Ethnicit	у					
Black	42.9%	22.6%	13.4%	13.4%	7.7%	100.0%			
White non-Hispanic	28.7%	21.7%	14.2%	21.6%	13.8%	100.0%			
Asian	31.8%	42.6%	19.3%	2.0%	4.4%	100.0%			
Hispanic*	21.8%	38.2%	18.3%	17.9%	3.8%	100.0%			
Total All Occupied Households	35.5%	27.6%	15.0%	15.0%	6.9%	100.0%			

Source: Census 2010 and Spillette Consulting

Core Census Tracts

Ethnicity / Race	Less than \$20,000	\$20,000- \$39,999	\$40,000- \$59,999	\$60,000- \$99,999	More than \$100,000	Total			
Number of Households									
Black	2,288	1,199	794	998	620	5,899			
White non-Hispanic	162	92	46	52	83	435			
Asian	37	93	20	-	-	150			
Hispanic*	170	200	130	54	53	607			
Total All Ethnicities	2,659	1,602	990	1,104	778	7,133			
Sha	re of House	holds for E	ach Ethnicit	у					
Black	38.8%	20.3%	13.5%	16.9%	10.5%	100.0%			
White non-Hispanic	37.2%	21.1%	10.6%	12.0%	19.1%	100.0%			
Asian	24.7%	62.0%	13.3%	0.0%	0.0%	100.0%			
Hispanic*	28.0%	32.9%	21.4%	8.9%	8.7%	100.0%			
Total All Occupied Households	37.3%	22.5%	13.9%	15.5%	10.9%	100.0%			

*Hispanics may be of any race.

Source: American Community Survey 2006-2010 and Spillette Consulting

VISUAL INDEX

"What placemaking is was totally new to me. I had no idea it existed. It's finding an area to bring attention and connectivity to, reminding people of the roots, and exploring how to improve its future. It's bringing people together that normally don't see each other. It's a community builder."

- Breanna Cotton

Landscape Architect Keiji Asakura conducts a summer 2012 architecture workshop for youth initiated by the Houston Branch of the National Organization of Minority Architects and co-sponsored by the Houston Texans YMCA, Asakura Robinson, the Southeast Houston Arts Initiative, and The Dawn Project.

Photo courtesy of Emily Peacock/TLC2.



METROPOLITAN TRANSIT AUTHORITY OF HARRIS COUNTY SOUTHEAST TRANSIT LINE CORRIDOR PUBLIC ART

THE DAWN PROJECT / JOHNSTONMARKLEE 2006 – 2014

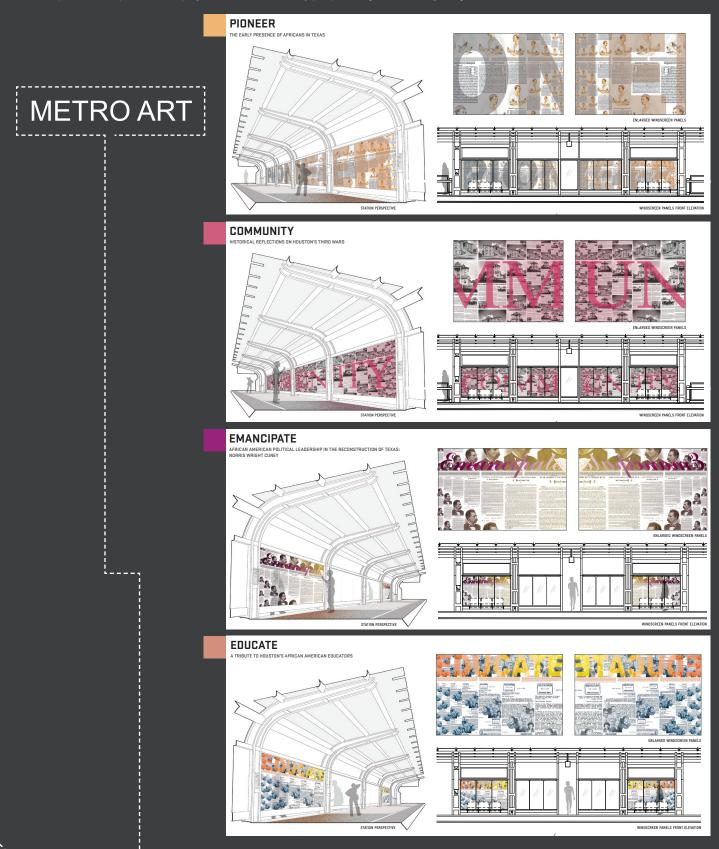


Carroll Parrott Blue and Sharon Johnston

The Southeast Transit Corridor Stations are located on the edges of Houston's Third Ward and in Southeast Houston, predominately African-American communities. Given this location The Dawn Project / Johnston Marklee team consciously focused on honoring the powerful contributions of Houston's African-Americans.

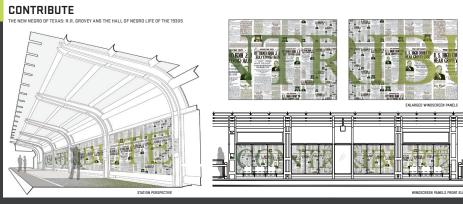
Our team worked with six history scholars who are at the forefront of their research and specializing in African-American history in Texas and the West. Each station has an essay embedded inside the windscreen design. This history is available by discovery by those who wish to read it.

Our combined team focused on local citizens in its selection of the people and events that have made history with far reaching impact. The scholars chose a mix of well-known and unknown histories. Each contributor and/or event is chosen for its power to generate a dynamic change that resonates from the past into the present. The project's theme is "ordinary people doing extraordinary things."

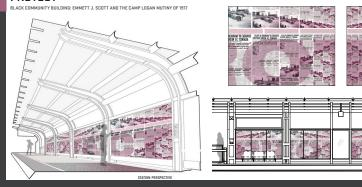


METRO ART



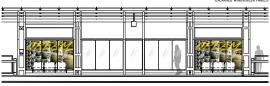


PROTECT





DREAM ARTIN LUTHER KING JR. -L.L.L.L.L.L.L. -






.








NATIONAL ENDOWMENT FOR THE ARTS OUR TOWN / CREATIVE PLACEMAKING

Creative Placemaking drives the Southeast Houston Arts Initiative.



SOUTHEAST HOUSTON ARTS INITIATIVE Creative Placemaking Strategic Plan

Healthy Connectivity
 Park at Palm Center Community Garden
 Southeast Houston Community Leadership Group
 Southeast Houston Wellness Committee
 BayouVoices
 Palm Center and MacGregor Park History Reports
 Public Art Interventions

2011 ACCOMPLISHMENTS

SUMMER 2011 PRELIMINARY WORK Park at Palm Center Survey

- California research trip
- Parks Best Practices report

FALL 2011 OUR TOWN KICKOFF

- Our Town study area defined
- Committees formed
- Brays Bayou tour
- Maurice Cox presentation



University of Houston students doing community surveying.



Maurice Cox and Southeast Houston Arts Initiative team visit Houston Mayor's Office.___



Looking west onto Brays Bayou in Southeast Houston.

ACTIVITIES 2011 - 2012


Community Outreach
 Conference Attendances
 Capacity Building Training
 Listening Sessions
 One Survey
 Art
 Architecture
 Landscape Architecture

Performing Arts Presentations and Celebration Charrette
 Strategic Plan and Startup Implementation Activities



CAMPUS COMMUNITY OUTREACH

The year's activities major focus involved a grassroots process to develop a creative placemaking strategic plan for the area. The images below represent these wide-ranging activities provided public access to topics ranging from parks and bayous to economic development and housing to community and educations institutions.



Photos courtesy of Patrick Peters and Trent Jefferson/ECOTONE.

FROM THIRD WARD TO SOUTHEAST HOUSTON MAP EVOLUTION

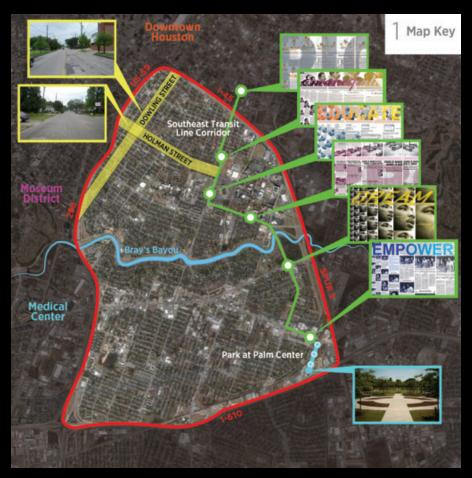


Figure 1

MAPS

The original area map that emphasized creative placemaking work in Third Ward's Dowling and Holman Streets area.



KEY PUBLIC ART LOCATION OPPORTUNITIES

Figure 2

This map details 13 potential public arts opportunities. This map was completed before we realized that creative placemaking goes beyond individual artists doing iconic stand-alone art. We now seek to incorporate the concepts of artists and other design professionals with area residents and business owners as part of the community development process alongside the participation of traditional urban planners and other civic-based professionals.





Figure 1

Using our newly designed Enterprise GIS map in order to access street and infrastructure information, this is our first attempt at designing a bicycle pedestrian pathway that connects the area's three parks, new transportation system, two renovated streets, two new schools, YMCA and public library branch.

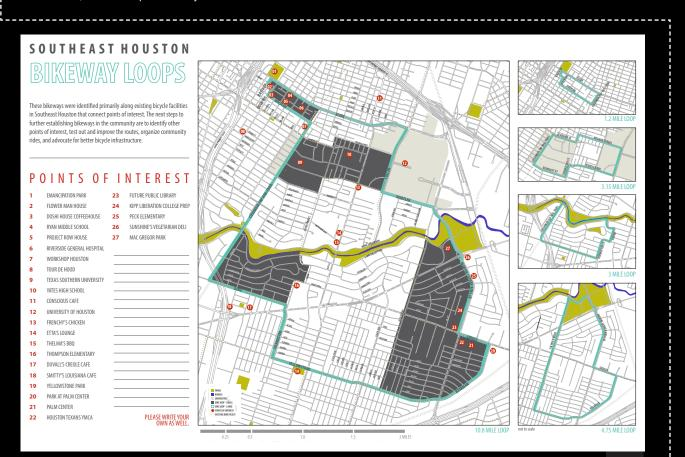


Figure 2

After members of our team participated in the Project for Public Spaces' 2012 Pro Walk/Pro Bike/Pro Place conference we designed a more comprehensive map that includes interactive ways for community members and others to participate in the planning process.

PALM CENTER



Palm Center has evolved from a thriving 1950s commercial epicenter to a 1980s dead mall to an active 2000s civic mall. The Southeast Houston Transformation Alliance aspires to work with Palm Center as it continues to evolve.

1950s



2000s



We have a potential opportunity to shift Palm Center from the 1950s commercial profitability model to the early 2000s civic mall model to a new model that also hosts a health and wellness district with Palm Center's civic mall at the center of this change.



The signs indicate the transition from a 1950s commercial mall into a 2000s civic mall.



The contrast in streets indicate movement from auto dependency to how the potential for transit oriented development could lead to a "complete streets" concept.

GRIGGS ROAD AT PALM CENTER



Photos courtesy of Patrick Peters. Image courtesy of Kareeshma Ali/Asakura Robinson.

This view illustrates an accentuated urban public environment at the Palm Center parking lot along Griggs Street with the YMCA in the background. The image also highlights the potential for this area to foster multi-modal transportation with the future light rail line and station, a potential bike-sharing program, and the introduction of a bike lane along with a more pedestrian-friendly streetscape. The parking lot offers an opportunity for community gatherings with minimal interventions such as the addition of food trucks, art installations, and live music.

PALM CENTER PARKING LOT



Photos courtesy of Patrick Peters. Image courtesy of Tara Mather/Asakura Robinson.

The Palm Center Lot rendering is facing south with Beekman Street and the Park at Palm Center to the left of the image. The rendering suggests that the hard surfaces at the parking lot of Palm Center can be excavated to create a more comfortable environment with added grass and trees. Bike lanes and sidewalks will provide a safe route from Griggs Road (with the light rail stop) to the Park at Palm Center. Food access will also improve. This location can feature a farmers' market, food truck venue, and fruit tree orchard.

PALM CENTER

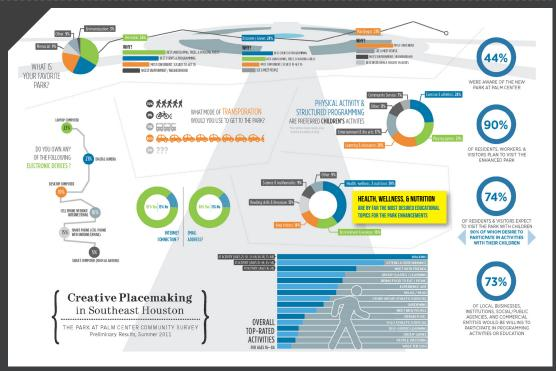


Figure 1

Image courtesy of Jessica Crowley/TLC2.

When a survey concluded that health, wellness and nutrition were by far the most desired educational topics for the park's enhancements, we sought to incorporate the community directive to address Health, Art, Nature, Environment and Sustainability concerns into the park's community garden into final design.

PARK AT PALM CENTER



Figure 2

Photos courtesy of /TLC2.

Getting to the Park at Palm Center and its community garden final designs included experimenting with a group of artists, landscape architects, graphic designers, computer programmer, residents and urban planner. This unlikely team worked together to address this community's need to include, through traditional and interactive multimedia formats, how health, wellness and nutrition needs are incorporated into the final park and garden design.

OUTDOOR DEMONSTRATION PLATFORM



Image courtesy of Raul Baez.

The University of Houston Collaborative Design/Build Studio's Outdoor Demonstration Kitchen at the Park at Palm Center received a 2012 Keep Houston Beautiful Honorable Mention.

Rainwater Harvesting

The slope of the roof of the shade structure directs rainwater into the rainwater harvesting system, where costems are used to slone the water which later can be used it to inspate the crops and plants of the community garden. The graphic panel, shown below, will be displayed on the structure to inform visitors about the water catterns and how the system is



174



Photovoitaic panels, located on the roof of the structure, are used to collect energy from the sun. This energy can then be used to provide lighting for the sinucture and to power other electric appliances that may be used on the site for cooking demonstra-





Nutrition and Health Information



PARK AT PALM CENTER COMMUNITY GARDEN



Image courtesy of Raul Baez.

INTERACTIVE ARCHITECTURE



Image courtesy of UH Graphics Communications Class.

THIRD WARD SUSTAINABILITY PROJECT

BayouVoices



Photo courtesy of Shelley Scott Wharton.



Image courtesy of Jessica Crowley/TLC2.

www.bayouvoices.org

BayouVoices started in May 2012 with a mix of Third Ward and Southeast Houston community youth and adult producers at a University of Houston School of Communication workshop. Directed by Matthew Williams of KQED Public Media, this intergenerational group has members from the Southeast Houston Arts Initiative, the Houston Advanced Research Center (HARC), Jack Yates High School, and University of Houston professors. Both groups share in co-directing BayouVoices, a website/blog about the Third Ward Sustainability Project and the Southeast Houston Arts Initiative.

PALM CENTER AND MACGREGOR PARK HISTORY REPORTS

Commissioned Palm Center and MacGregor Park histories reveal that Palms Center was Houston's first outdoor shopping mall in the 1950s and that the youth tennis training program at MacGregor Park's Homer T. Ford Tennis Center produced Zina Garrison and Lori McNeil, world-class tennis players, in the 1970s.

≫ Palms Center ∽

AN HISTORIC CONTEXT REPORT BY STEPH MCDOUGAL MCDOUX PRESERVATION LLC

PREFARED FOR THE "OUR TOWN SOUTHEAST HOUSTON" INITIATIVE A PROJECT OF THE UNIVERSITY OF HOUSTON FUNDED IN PART BY THE NATIONAL ENDOWMENT FOR THE ARTS.

MAY 2012

≫ MACGREGOR PARK ∽

AN HISTORIC CONTEXT REPORT

BY STEPH McDougal McDoux Preservation LLC

PREPARED FOR THE "OUR TOWN SOUTHEAST HOUSTON" INITIATIVE A PROJECT OF THE UNIVERSITY OF HOUSTON FUNDED IN PART BY THE NATIONAL ENDOWMENT FOR THE ARTS

MAY 2012



Photo courtesy of Shelley Scott Wharton.

This photograph shows former youth tennis team members with the team's legendary coach, John Wilkerson (in red shirt) when the group assembled to record its oral history.



THE EVALUATION

CUTTING TEETH ON CREATIVE PLACEMAKING: Southeast Houston Arts Initiative Case Study

November, 2012

Anne Gadwa Nicodemus



Anne Gadwa Nicodemus is principal of Metris Arts Consulting, which provides research, analysis, and planning support to help communities strengthen the arts – and vice-versa. A choreographer/arts administrator turned urban planner, Nicodemus writes and speaks extensively about creative placemaking and artist spaces. Nicodemus holds a Masters of Urban and Regional Planning from the University of Minnesota's Humphrey School of Public Affairs and a B.A. from Oberlin College. Please visit metrisarts.com to access recent publications including *Creative Placemaking* (Mayors Institute on City Design), *How Art Spaces Matter* (Artspace), and *Arts and Culture in Urban and Regional Planning* (Journal of Planning Education Research).

Acknowledgements

Over 50 individuals informed our findings through interviews, focus groups, and through survey responses. We thank you for your contributions, and hope that this report does justice to your insights. Many thanks to Carroll Parrott Blue of the University of Houston who commissioned this research and initiated the project it evaluates. We commend your commitment to critical self-learning and willingness to broadly share those lessons. For research support, we also thank Gwen Fedrick, Steve Spillette, and particularly Gabriel Durham who coordinated and conducted numerous interviews. For its financial support, we thank the National Endowment of the Arts' Our Town grant program.

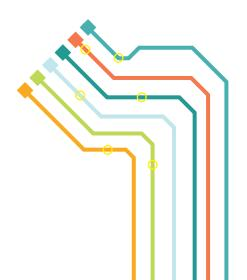


Table of Contents

Executive Summary	•••••
Introduction	
Evaluation Objectives	
Methods	
Background	
Context: Houston And A Place Without A Name	
Southeast Houston Arts Initiative: What Was It?	
The Players	
Circuitous Paths	
Initial Impacts	
The Planning Process	
Expanded Thinking	
Empowering Residents to Shape Their Environment	
Breaking Down Silos	
Artwork: Anticipated and Achieved	
Strengths, Challenges And Lessons Learned	
Strengths	
The Initiator: Connector, Cultivator of Opportunities, Determined, Resourceful	
Connecting to Inspiring Thinking And Practices from Around the Country	
Commitment to Community Empowerment	
The Participatory Community Celebration	
The Plan: Community Priorities and Linked Strategies and Assets	
Challenges	
Funding	
Communication: Struggles to Convey Objectives and Limited Resources	
Community Engagement	
Artists: Difficulty Clarifying and Funding Roles and Sustaining Involvement	
Mixed Success Leveraging Institutional Partners and Stakeholders	
Implementation	
Recommendations for Project Organizers	
Key Takeaways for Creative Placemaking Funders and Practitioners	
Initiators: Move Beyond Make or Break	
Attracting Political Will: Balance the Holistic and Specific	
Tell Your Story – Clearly, Often, Through Multiple Modes	
Offer Hands-On, Generative Activities Throughout	
Partnerships: Invest in Thorough, Upfront Explorations	
Keep The Creative in Creative Placemaking	
Support Opportunities for Field Building	
Conclusions	
Appendices	



Executive Summary

The Southeast Houston Arts Initiative is a creative placemaking effort initiated by University of Houston research professor Carroll Parrott Blue with leadership funding from the National Endowment for the Arts. This evaluation explores a range of questions of interest to project stakeholders and the larger creative placemaking field. What initial impacts did it generate? What was most effective about the project? What challenges did it face and how were they met? What larger lessons can project organizers and others interested in launching or funding creative placemaking efforts draw from these experiences?

To address these questions, we integrated a range of methods. Through 22 one-on-one interviews and four focus groups, we queried over 30 participants who ranged from paid consultants to representatives of partner organizations and government officials to community residents. We surveyed participants in the initiative's public events, reviewed project documents, toured and photographed the area, and drew on ongoing informal phone and email updates with project organizers.

So that readers can better understand impacts and lessons learned, we provide background on the local geographic context, characterize the initiative's major activities and outcomes, describe the people and institutions involved, and document how and why the project's scope shifted over time:

The absence of comprehensive zoning and a complicated system with numerous public authorities and layers of government influence Houston's land use decisions. Before the initiative, Southeast Houston was unnamed and it still lacks a widely recognized identity of place. African-Americans make up a majority of residents, with a growing younger Latino population. It faces a confluence of major infrastructure and development projects. The opportunity to coordinate and enhance these developments motivated the project organizers' efforts.

In its initial year, a staggering number of activities fell under the Southeast Houston Arts Initiative umbrella, but at its core was a strategic planning process with a heavy emphasis on collaborative learning and community engagement. The resulting plan advances "healthy connectivity" through a bike/hike trail that links area assets, new spaces for cultural programming, and art and media installations. Concurrently, the plan supported the development of three pilot artwork installations at the Park at Palm Center and the adjacent community garden, with installations anticipated for early 2013. These include a simple outdoor kitchen with educational panels and links to online games; a solar art shed, which provides secure equipment storage and a site for an interactive solar-powered sound/video installation that promotes vegetable gardening; and Community Print Path, which (pending approval and funding allocation) will feature impressions of community members' footprints and links to audio recorded memories, hopes, and experiences of the area. A number of individuals and organizations shaped the initiative and contributed resources. Carroll Parrott Blue, a research professor at the University of Houston and filmmaker launched the effort. The University of Houston and City of Houston were the official lead institutional partners. The University contributed \$150,000 of in-kind staff and salary expenses. Faculty comprised key project contributors, though no administrators championed or institutionalized the initiative. A number of city officials and agencies lent support and involvement in different capacities, but Minnette Boesel, the mayor's assistant for cultural affairs, became the strongest champion within the city. Two paid consultants, residents active in the leadership of civic clubs, and volunteer architects and an IT expert comprised the core working group. Dozens of other institutions and agencies participated, some by collaborating on discrete events, others through representation on the steering/stakeholder committee.

The project's scope shifted considerably over time. Some changes were responses to factors outside of organizers' control. Reductions in funding and shifts in partners' geographic focus prompted Blue to scale back the project's geographic focus and concentrate on a strategic planning process and production of one pilot artwork, as opposed to the over 30 artwork sites listed in the original proposal. Other shifts were the result of iterative learning. An influential visit by placemaking expert, Maurice Cox, prompted a shift from providing artist trainings to broader listening sessions that would allow community members and arts and design professionals to holistically view the area. One interviewee characterized the year's work as "an intention to listen and find the project." Community explorations revealed an interest in health, wellness, and nutrition, which informed the plan's theme of "healthy connectivity." The passions and interests of project leadership also contributed to shifts in the project's scope. Blue's interests in holistic connections was one reason why, ultimately, the project area expanded back out beyond the Park at Palm Center's immediate vicinity to include linkages and connections to other area assets.

What were the initial impacts of these activities? Interview and survey findings suggest that the planning process helped expand the way a range of Houstonians think about art, design, and the possibilities of creative placemaking. By encouraging residents to help shape their own environment, it deepened civic engagement. Lastly, it fostered interaction among community members by breaking down institutional and professional/lay-person silos.

The artwork development provided University of Houston students and faculty and an emerging artist with valuable and unique experience in the public art realm. The demonstration platform has already sparked interest in incorporating simple outdoor kitchens in other community gardens, and provides park users with a custom enhancement far below cost. Once installed, the artworks' anticipated impacts include increasing community member's sense of investment in the park, promoting gardening and nutrition, and providing compelling, interactive hubs for the park and community garden.

The Southeast Houston Arts Initiative brought to bear a range of strengths, and numerous interviewees attested to its most effective offerings. The project initiator's determined nature, resourcefulness, and ability to connect people and cultivate new opportunities greatly enhanced the project. By connecting Southeast Houston to inspiring thinkers and practices from across the country, organizers both broadened individuals' perspectives and strengthened their own approach to the planning process. A sincere commitment to community empowerment helped catalyze the initial civic engagement impacts and ensure that the resulting strategic plan reflects community values. The initiative's most widely lauded offering was a participatory community celebration that provided residents with multiple, creative platforms to voice their ideas for Southeast Houston's past, present, and future. Lastly, organizers expressed pride that the strategies proposed in their plan both reflect the community driven themes of healthy connectivity, and outline ways in which planned physical developments can be enhanced.

A myriad of challenges tested the initiative. First, project organizers struggled to align ambitions and financial resources. They scaled back the project scope when the NEA awarded only 40 percent of the amount they requested. Blue simultaneously solicited additional funds from individual donors. Secondly, the initiative faced serious challenges around communication. Interviewees voiced that project objectives had not been clearly conveyed and that crucial communication pieces came online late or were missing entirely. The project's shifting scope, limited financial resources, and the organizers' individual communication strengths and weaknesses all contributed to these shortcomings. Community engagement presented another area that challenged project organizers. Despite success engaging certain resident groups, the initiative had less success involving Latinos, renters, and youth. Engagement efforts experienced other unique hurdles - a lack of passion for the Park at Palm Center, difficulties providing tangible outcomes to sustain interest, and challenges making the case for art or creative placemaking amidst pressing infrastructure and economic needs. Project organizers also faced difficulty clarifying and funding artists' roles and sustaining their involvement. In addition, they experienced mixed success leveraging institutional partners and stakeholders. Although organizers made strides cultivating the support of key public agencies and property owners in the project area. some critical relationships also frayed. Some members of the steering committee perceived that the project's scope deviated too far from what initially attracted their involvement and/or failed to see the community engagement process as legitimate. Lastly, the initiative faces challenges around implementation. Core working group members are actively grappling with questions of who will drive the plan forward and what their capacity assets and limitations may be.

Reflecting on these challenges, we offered project organizers six recommendations for moving forward, detailed in the main report:

- 1. Fundraising: develop infrastructure and don't just "follow the money"
- 2. Invest in skilled communicators and communication tools
- 3. Redress community engagement "holes" with Latinos, renters, and youth
- 4. Clarify what unique value artists bring to the initiative and pair with commensurate resources
- 5. Nurture key relationships and cultivate new allies
- 6. Advance implementation by finding a viable leadership structure

We also drew on our analysis of the initiative's process, strengths, and challenges to develop lessons learned for the broader field of creative placemaking funders and practitioners:

- Initiators: move beyond make or break
- Attracting political will: balance the holistic and specific
- Tell your story clearly, often, and through multiple modes
- Offer hands-on generative activities throughout
- · Partnerships: invest in thorough, upfront explorations
- Keep the creative in creative placemaking
- · Support opportunities for field building

To elaborate, leaders initiate projects and their unique strengths (and shortcomings) heavily influence its direction. Before investing in a project, funders may wish to establish probes to gauge the attributes of individual leaders. Project initiators should attempt self-assessments to attract talent to augment their own skill sets.

To successfully build political will, projects must strive for an effective balance between the holistic and specific. Projects must be broad enough to attract diverse stakeholders but be discrete enough that supporters see objectives as achievable and know what they are rallying around.

Creative placemakers should not underestimate the importance of clear and consistent communication and take advantage of multiple modes of dissemination. By doing so, projects can build more momentum and widen interest and participation, whereas the absence stymies efforts.

For planning efforts, include hands-on, generative activities throughout. These platforms fuel excitement and are effective means for participants to substantively influence content and direction.

Sustaining collaborations and partnerships presents inherent challenges; creative placemakers who invest time, up-front, to clarify objectives and make sure that all key partners are on the same page about roles and expectations, maximize their chances for success.

By definition, creative placemaking efforts are rooted in arts and culture. Those wishing to launch creative placemaking efforts should engage in candid dialogues, early on, to clarify artists and/or arts and cultural activities' unique value and then pair with commensurate resources.

Lastly, creative placemaking practitioners hunger for opportunities to learn from one another's experiences. Funders should consider increasing support for field building opportunities including convenings, webinars, and written case studies.

In conclusion, though just one window, this evaluation considerably advances understanding of the range of dynamics that underpin creative placemaking efforts. Funders and creative placemaking practitioners can draw on these lessons learned to inform their work. Locally, the initiative's organizers are now empowered with new insights on initial impacts, what they did most effectively, and opportunities for improvement. Time will tell to what degree the plan's strategies are implemented and long-term livability objectives are met, but we look forward to watching the momentum build.

Introduction

Evaluation Objectives

This evaluation analyzes and shares lessons learned through the Southeast Houston Arts Initiative, a creative placemaking effort initiated by University of Houston research professor Carroll Parrott Blue, with leadership funding provided through a National Endowment for the Arts Our Town grant. For those unfamiliar with the term creative placemaking, it is a process through which cross-sector partners strategically shape a place's social or physical character around arts and cultural assets.¹ As advanced by the National Endowment for the Arts (NEA), creative placemaking's objectives are to promote community "livability," which includes improving quality of life, encouraging creative activity, creating community identity and a sense of place, and revitalizing local economies.² The Southeast Houston Arts Initiative was one of only 51 recipients of the inaugural Our Town grants.

This research addresses a range of questions of importance to Southeast Houston Arts Initiative stakeholders (project organizers, area residents, organizational and governmental partners, and funders) and those interested in launching or funding other creative placemaking projects in Houston or across the country. What were the initiative's initial impacts? What has been most effective about the process? How did organizers and participants meet challenges and how can they prepare for those ahead? The University of Houston, with funding from the NEA, commissioned Metris Arts Consulting to conduct this evaluation. Through it, the Southeast Houston Arts Initiative hopes to achieve three objectives:

- 1. Analyze and share lessons learned, so that the effort can serve as a model for other creative placemaking efforts in Houston and nationally
- 2. Enhance its capacity to garner resources for continued work
- Meet the NEA reporting requirements on outcomes and measurements.

As committed critical self-learners, project organizers sincerely want to understand what they did effectively and

how they can improve their work moving forward. When they embarked on this project, the practice of creative placemaking felt like uncharted territory, so they sought out resources to inform and strengthen their work and decided, in turn, to share their experience with others. This evaluation is a companion piece to the initiative's creative placemaking strategic plan, *Pathways to Southeast Houston's Future*. Whereas the plan lays out a vision and strategies for Southeast Houston and celebrates the year's accomplishments, this case study thoroughly investigates impacts to date, how outcomes were accomplished, and larger lessons.

Methods

To develop our findings, we integrated a range of methods. We interviewed and conducted focus groups with a broad range of stakeholders. We surveyed event participants, reviewed project documentation, and toured and photographed the project area. We also drew from ongoing informal phone and email updates with project leaders.

Thirty-one different individuals informed our findings through 22 one-on-one interviews and four focus groups. These included paid consultants, artists, and core volunteer working group members (community residents, architects, and other professionals). We also interviewed members of the steering/stakeholders committee, such as representatives from partner organizations and government officials. We reached out to known critics, as well as supporters. For a complete list of interviewees and their affiliations, see Appendix A: Interview and Focus Group Participants. To provide the initiative with real-time feedback, we conducted six of the interviews and two focus groups in March 2012. We produced an internal summary of findings so that organizers could strengthen their approach mid-process. The majority of interviews and two remaining focus groups occurred in July 2012, closely following dissemination of the summary version of the strategic plan.

Through a survey to participants in the initiative's public events, we solicited feedback on what motivated and discouraged attendance, the degree to which events advanced the plan's objectives, strengths and weaknesses in terms of public participation and content, and ideas for improvement. For full survey results and response rates, see Appendix B: Survey on Southeast Houston Arts Initiative Public Events.

Our document review included the grant applications to the NEA, mid-process update documents, drafts of the strategic plan, press coverage, and event fliers.

This report first introduces the project with background on its local context, main objectives and activities, protagonists and stakeholders, and critical shifts in the process. We next summarize the initiative's initial impacts. An in-depth process evaluation follows, in which we critically examine the project's strengths and challenges. We offer recommendations specific to the initiative and draw out key-takeaways for the broader field of creative placemaking funders and practitioners. Lastly, we summarize our findings and conclusions.

¹ Ann Markusen and Anne Gadwa, *Creative Placemaking*, White Paper (Washington, D.C.: Mayors' Institute On City Design, National Endowment for the Arts, 2010), http://www.nea.gov/pub/CreativePlacemaking-Paper.pdf.

² National Endowment for the Arts, "Our Town," Grants: Apply for a Grant, n.d., http://www.nea.gov/grants/apply/OurTown/index.html.

Background

To illuminate the Southeast Houston Arts Initiative, we explore its local context, main activities and outcomes, the people and institutions that fueled the initiative, and the ways in which its scope shifted over time and why. By providing this foundation, readers will better be able to interpret the initiative's impacts and lessons learned.

Context: Houston and a Place Without a Name

Place is central to the operating definition of creative placemaking. All cities are unique, but one Houstonian reported, with almost obstinate pride, that what "works" in Los Angeles or Philadelphia will not work in Houston. It's the fourth largest city in the U.S. and the largest without comprehensive zoning. The alternative system of land use regulations, and legal covenants, often results in incongruous architectural forms and land uses occurring cheek by jowl across Houston's flat, low-lying cityscape. Steve Spillette, who coordinated the Southeast Houston Arts Initiative planning process, explained that Houstonians aren't used to thinking about public space and that a rapid tear down and rebuild mentality results in few historic buildings.

"Oil runs this city's economy" is how Professor Blue, who initiated and led the Southeast Houston Arts Initiative, characterized Houston's economic base. In addition to the energy sector, the massive Texas Medical Center constitutes a city within a city, with its own impressive skyline. However, a new study commissioned by Houston Arts Alliance and the University of Houston reveals that Houston has a sizable and growing, though often overlooked, creative economy. They found that Houston's creative economy employs more people than Texas Medical Center. Between 2001 and 2011, Houston also saw larger creative-sector job growth than the Dallas, Miami, Philadelphia, Chicago, and Los Angeles metropolitan areas.³

A number of fragmented public authorities and layers of government influence land use – the strong mayor/city controller system in city hall and its public works, planning and development, and parks and recreations departments; the redevelopment authorities charged with administering tax increment reinvestment funds; management districts that use commercial property assessment funds to provide services; and METRO, which is currently constructing the six mile Southeast Light Rail line. At the sub-city level, the city is carved into nine city-council districts. Citizens organize through a system of civic associations, and neighborhood and super neighborhood organizations.

Nestled within this complex, and uniquely Houston, context is the creative placemaking local project area. Southeast Houston lies about three miles southeast of Houston's central business district, with the major institutions of the University of Houston and Texas Southern University falling between. Rice University and Texas Medical Center are also south of the central business district, but are west of Southeast Houston. Until recently, Southeast Houston was a place without a name. Much to the chagrin of local residents, Houstonians unfamiliar with the area often conflate it with the Third Ward neighborhood, which lies to the northwest. One planning process participant explained that the name Southeast Houston had to be invented for the project because there was never any clear label before, due to lack of attention. Palms Center, Houston's first shopping mall is still many community members' predominant association with Southeast Houston, although its heyday only spanned the 1950s and 60s.

Interviewees currently characterize Southeast Houston as being primarily populated by older African-Americans with a growing, younger Latino population. A demographic analysis prepared by Spillette from 2010 Census and 2006-2010 American Community Survey data supports these observations. In the Census Tracts most closely approximating the Southeast Houston Arts Initiative project area boundary, 83 percent of households are black, with Hispanic-headed households comprising 8.5 percent. Renter and owner households are spilt nearly 50/50, and over 40 percent of owner-occupied households were headed by



Sample Southeast Houston housing stock. Photos courtesy of Emily Peacock/TLC2.

³ EMSI, The Creative Economy of Houston: A Comprehensive Study of Creative-Sector Industries and Their Impact on the Houston Economy (Houston Arts Alliance and University of Houston, July 2012), http://www.houstonartsalliance. com/images/uploads/documents/The_Creative_Economy_of_Houston.pdf.



Panorama of Park at Palm Center and the adjacent Palm Center. Photo courtesy of Raul Baez.



Figure 1 Map of Key Arts Opportunity Sites. Map courtesy of the Southeast Houston Arts Initiative.

blacks aged 65 or older. Southeast Houston's housing stock ranges from high-end, to post-war ranches (some well maintained and some dilapidated), to custom architect designed (see photos). Southeast Houston currently tracks below the city in terms of income; nearly 60 percent of all households earn less than \$40,000, with 37.3 percent earning under \$20,000, whereas Houston's overall median income is \$42,962. See pages 25-27 for detailed demographic charts and data. Project stakeholders anticipate that the socio-economic composition of the area's residents may shift due to impending physical developments.

Southeast Houston is now in the throws of a number of major infrastructure and land use changes (see Figure 1). METRO's new Southeast Light rail line will terminate at Palm Center (now anchored by a non profit dedicated to supporting small businesses). Two new schools, a library branch, and a YMCA have also recently been constructed or will imminently break ground. Streetscaping projects are on the docket for portions of Old Spanish Trail and Griggs Road. Southeast Houston also hosts a brand-new urban park, the Park at Palm Center.⁴ The convergence of these major, yet previously uncoordinated, investments proved to be a primary motivation for the Southeast Houston Arts Initiative planning effort.

• Southeast Houston Arts Initiative: What Was It? Over the course of the year, an incredible breadth of activities occurred under the auspices of the Southeast Houston Arts Initiative. Off the top of her head, Blue recounted, "We had a survey. We organized groups. We did listening sessions, workshops, field trips, an art installation in a community garden, a park art installation, a wildflower field." When asked to characterize the core activities of the Southeast Arts Initiative, participants from a focus group of actively involved community representatives jokingly replied, "Meetings. We had lots and lots of meetings."

The major focus of the year's activities involved a grass-roots process to develop a creative placemaking strategic plan for the area. A series of six "listening" sessions provided local community members and arts and design professionals with opportunities to learn from key area stakeholders about topics ranging from parks and bayous, to economic development and housing, to community and educational institutions. Three seminars connected participants to leading national thinkers on placemaking and other innovative approaches to architecture and design. A survey of over 300 people helped prioritize the themes of health education, nutrition and wellness for the Park at Palm Center's future use and the larger strategic plan. Small delegations traveled to California, New York City, and Baltimore to soak up innovative approaches to placemaking featured at



Celebration Sign-in. Photos courtesy of Emily Peacock/TLC2.

⁴ Although the shopping mall was called Palms Center, it has been renamed Palm Center.



Scenes from the Community Celebration Event, May 2012. Photos courtesy of Emily Peacock/TLC2. Collage by Carroll Parrott Blue.



Maurice Cox seminar with the Artist and New Media and Design Professionals working groups, November 2011. Photo courtesy of Patrick Peters.



Flood Disaster Community Meeting, January 2012. Photo courtesy of Patrick Peters.



Chef Tarsha Gary tours University of Houston students through community garden. Photo courtesy of Patrick Peters.

conferences, seminars, and workshops. Through local field trips, participants toured area community gardens, Brays Bayou, and the Park at Palm Center and Palm Center, which provided them with a more concrete understanding of the project area and potential assets and connections to explore. To provide a foundation of knowledge to support the future development and revitalization of the area, a historic preservation consultant prepared reports and presentations on the histories of MacGregor Park and Palm Center. Tiers of working groups informed and guided the process and also offered platforms for citizens and art and design professionals to actively collaborate. The process culminated in a much beloved community celebration. Residents shared their thoughts on the Southeast Houston's past, present, and future through activities that ranged from video interviews, to scans of family heirlooms, to discussions that used large-scale maps as focal points. Through a charrette process closely following the event, a team of artists, designers, and core community participants synthesized the ideas generated during the celebration.

Southeast Houston Arts Initiative's creative placemaking strategic plan, *Pathways to Southeast Houston's Future*, represents the major output of these broad ranging activities. Under an overarching theme of "healthy connectivity," it proposes a new bike/hike trail that would connect Southeast Houston's three parks and two planned light rail stops and METRO bus connections; new spaces for cultural programming including a farmer's market and art fair; and art and media installations that are educational, culturally relevant, and/or extend the experience into the digital/virtual realm with QR codes and web/social media tie-ins.

The connections and relationships fostered through the planning process also helped catalyze a number of spinoff projects, some of which were also financially supported through Southeast Arts Initiative funding. For instance, the Houston chapter of the National Organization of Minority Architects (HNOMA) recently sponsored two one-week art and architecture workshops for youth enrolled in the YMCA's



BayouVoices workshop participants. Photo courtesy of Johnny Hanson.

summer program. Keiji Asakura, the landscape architect for the Park at Palm Center, is open to trying to incorporate elements of the youth designs into the park. In addition, through collaboration with the Houston Advanced Research Center (HARC), 15 youth, adults, and educators from both Southeast Houston and the Third Ward neighborhoods came together for a three-day digital media workshop. Through digital storytelling, photography, object scanning, and community mapping, participants generated content for BayouVoices (www.bayouvoices.org), a student-led community blog set to debut in Fall 2012.

Running in tandem to the planning process were efforts to produce pilot project artwork installations at the Park at Palm Center. However, with actual installations to occur in early 2013, community members and other stakeholders were less aware of these efforts.

The Southeast Arts Initiative leveraged personal and institutional relationships and/or contributed funding to support the development of three discrete pilot pieces: University of Houston architecture and graphics communication faculty and students worked collaboratively to produce a shade structure/demonstration platform and educational panels and online games (see image). The platform will function as a simple outdoor kitchen, a hub for the community garden adjacent to the Park at Palm Center. Panel signage promotes gardening and nutrition with cohesive graphic elements. Posted URLs and QR codes will link to student-designed educational games on gardening, nutrition, and healthy eating.

Architecture professor Patrick Peters and his collaborators also received a separate opportunity to develop the Sun-Stop Para-Sol Solar Art Shed, which will securely store the demonstration platform's counters and fridge when not in use. Solar panels and water harvesting will demonstrate environmentally sustainable practices. The shed provides a site for an interactive, solar-powered sound/video installation, designed by graphics communication professors Cheryl Beckett and Beckham Dossett. Through whimsical animation and imaginative collage, six videos will each illustrate an aspect of vegetable gardening.



Rendering of the demonstration platform and storage shed to be installed at the Park at Palm Center Community Garden. Image courtesy of Raul Baez.



Rendering of *Community Print Path*, proposed artwork at the Park at Palm Center. Photo credit: © Carrie Schneider 2012.

Lastly, the Southeast Houston Arts Initiative provided a modest stipend for artist Carrie Schneider to develop an interactive art proposal, and has pledged \$9,500 to OST/ Almeda Corridors Redevelopment Authority towards its installation. The proposal is still awaiting the redevelopment authority's final approval. The planned *Community Print Path* would feature community members' footprints, along with writings or durable objects they wish to contribute, imprinted in concrete waveforms along a path in the Park at Palm Center. Each wave would be stamped with the URL for the companion website, HearOurHouston.com. The website would feature those community members' audio recorded memories, hopes, and experiences of the area and invitations and instructions on how to contribute one's own audio tour.

The Players

A number of individuals and organizations shaped the initiative and contributed resources. Blue donned the mantle of the visionary initiator. As a research professor in the University of Houston's Center for Public History, an interactive multimedia producer, and an award winning filmmaker, Blue might appear to be an unlikely champion for a local creative placemaking project. However, her intellectual curiosity and sincere desire to improve her surrounding community propelled her into the role. Professor Blue learned of the Our Town grant opportunity and rapidly pulled together an ambitious proposal with numerous partners. The Southeast Houston Art's Initiative's financial partners included The University of Houston (UH), OST/Almeda Corridors Redevelopment Authority, and the Dawn Project (Blue's 501c3 organization), with the University of Houston and the City of Houston named as the lead partners.

UH was the official lead partner on the NEA's grant application and administered the grant funds. Overall, the University contributed close to \$150,000 in funds and in-kind staff and salary expenses. This included Blue's salary, office space, and graphic design and editorial support. Beyond Blue, other instrumental contributors to the Southeast Houston Arts Initiative were also UH faculty, including Patrick

Peters, Cheryl Beckett, Sibylle Hagmann, and Jose Baez-Franceschi. One research professor's initiative, therefore, broke down silos within the University and catalyzed collaboration between faculty and administrators in the Center for Public History, College of Architecture, and School of Art. The Provost's Office, as well as deans and directors of individual colleges and centers, coordinated the University's formal institutional involvement. Some key project collaborators perceived this as quite limited. Spillette explains that UH was a partner primarily by means of individual professors' interests. Patrick Peters, who also works on the UH master plan, explained that as a larger institution, "The University of Houston really didn't play a role in this case. Carroll really did it through writing the grant. The University was willing to not get in the way." Relative freedom from additional layers of bureaucracy may have helped motivated professors reach their accomplishments. Through an end-of-process assessment, however, Blue newly recognized the full extent of UH's financial and in-kind support, which she credited as a major factor in the initiative's success. For instance, support from a high-ranking university administrator and the Texas Learning and Computation Center leveraged additional funds and may have resulted in a sustained, long-term commitment to the project. Only through future comparative case studies will we be able to infer whether the Southeast Houston Arts Initiative had relatively limited formal institutional support, and the degree to which that affects successful outcomes.

The City of Houston lent support and involvement through a variety of capacities and roles. Through the city's digital inclusion initiative, the Park at Palm Center should soon be a free public WiFi hotspot. Elected officials track the project and increase their involvement when the Southeast Houston Arts Initiative dovetails with their own policy agenda. For example, Mayor Annise Parker sent an enthusiastic email after viewing a BayouVoices video. Councilmember Wanda Adams has expressed interest in the farmers' market concept, because of synergies with her work to support food banks and expand access to nutritious food. Councilmember Adams' office maintains representation on the project's stakeholders' committee, as does the department of parks and recreation. However, the city's strongest champion was Minnette Boesel, the mayor's assistant for cultural affairs. She sat on the steering/stakeholders committee and provided extensive feedback on draft communication pieces and the plan itself, including conveying standard conventions for policy makers (bullet points, succinct language, etc.). She introduced the project to key players in city government, including the chief economic advisor to the mayor, who she describes as "the rainmaker" for Houston. Unfortunately, the in-kind support that Boesel and Blue originally envisioned that the city's planning department would provide never manifested, due to severe departmental budget cuts. As Spillette sums up, "Officially naming the City of Houston as a partner is a work in progress, but I'm hopeful."

When asked to reflect on the most important lessons learned, without missing a beat Blue replied, "People are the most important element in the whole process." The core team that Carroll assembled included two paid consultant support staff - Steve Spillette, an independent urban planner who had distinguished himself by crafting a detailed vision plan for Houston that the city council unanimously voted to enact, and Gwen Fedrick, a retired METRO employee with extensive ties to the area and connections to small businesses. A small group of area residents - Paulette Wagner, Preston Roe, multiple generations of the Cotton family, Dr. Teddy McDavid, and Wilbert Taylor - dedicated extensive time to act as stewards of the project. Many of them lead civic associations or neighborhood groups and helped link the initiative to broader constituents. Architects and an IT expert engaged as ongoing volunteer thought partners and lent their technical expertise. They include Patrick Peters, an energetic University of Houston architecture professor, and Keji Asakura, the highly respected local landscape architect responsible for the Park at Palm Center's design. Krist Bender, director of information technology and social media for HARC, developed the project's website and spearheaded BayouVoices. Cedric Douglas, a young local architect and University of Houston alum, coordinated a revamped outreach effort to artists and designers this spring.

The Southeast Houston Arts Initiative also involved dozens of other institutions and agencies in a range of capacities. Some collaborated on discrete initiatives and events, including the Houston Arts Alliance, landscape architecture firm Asakura Robinson, Social Agency Lab, HARC, Houston Texan's YMCA, HNOMA, the Bayou Preservation Association, spoken word group METAFour, and Jack Yates High School. Houston Business Development, Inc, owner of the Palm Center complex, donated countless hours of free meeting and event space. Steering/stakeholders committee members received project updates and assumed advisory roles, with the hope that they will actively support the plan's recommendations. Representation included community members and key public agencies that own or operate the spaces where

Map Key

Figure 1 (Refer to page 35)

projects might emerge from the strategic plan: OST/Almeda Corridors Redevelopment Authority; Greater Southeast Houston Management District; METRO; Houston Business Development, Inc.; and Houston Texans YMCA. Through the listening sessions, many of steering/stakeholder committee members also gave public presentations about their work or contributed to panel discussions.

Circuitous Paths

The Southeast Houston Arts Initiative achieved its main objectives, but the pathways to those outcomes evolved considerably from what was originally proposed. As Spillette recalled from when he initially invited steering committee members to participate:

I said we want to get two things done: a creative placemaking strategic plan and a pilot project. We definitely got those things done...Sometimes it felt like, 'Oh my gosh, we're going in new directions.' Actually, we're doing what said we were going to do; it's just that, when we were down in the weeds, it felt like we were going somewhere we didn't intend...There was an evolution, but not a change in the overall scope of the project.

How and why did its scope shift over time? Some of the evolutions were responses to changes in circumstances beyond the project leaders' control. Others represented shifts to better incorporate suggestions from placemaking experts or emerging community priorities. In addition, the passions, curiosity, and interests of leaders also heavily influenced the project's scope and direction.

Reductions in funding and changes in partner organizations' plans prompted major shifts in the project's scope and focus. The initial proposal to the NEA encompassed a larger geographic area, which was reflected in the project's original name, "The Third Ward Arts Initiative" (see Figure 1). However, the NEA's \$100,000 grant award was less than half of the \$250,000 requested. In addition, the board of



Figure 2 (Refer to inside front cover)

The final project area (right), is about two-thirds that of the original (left) and omits the historic Third Ward neighborhood to the northwest. Maps courtesy of the Southeast Houston Arts Initiative and Patrick Peters.

directors of OST/Almeda Corridors Redevelopment Authority (the entity charged with administering the area's tax increment reinvestment funds and one of the listed partners on the grant application) elected to postpone work on two of the three project sites. The planned street reconstructions in the Third Ward neighborhood would no longer take place during the grant period, although the work at the Park at Palm Center would. Including cash and in-kind matches from the project's financial partners, the budget was reduced from \$510,000 to \$255,000. To bring the project into alignment with these changes, Blue opted to scale back the geographic scope, shift the focus to a strategic planning process, and produce only one artwork pilot project at the Park at Palm Center as opposed to the over 30 sites listed in the original proposal. Shifting the project's geographic focus to be more concentrated around the Park at Palm Center area resulted in a reshuffling of project partners. Three organizations that contributed letters of endorsement or partnership commitments phased out their involvement, including the acclaimed Project Row Houses, a nationally recognized creative placemaking forerunner. Ultimately, the project area expanded back out beyond the Park at Palm Center's immediate vicinity, but still omitted the historic Third Ward and is a smaller overall area than first proposed (see Figure 2).

While the above changes were reactions to circumstances outside of the project organizers' control, other shifts represented intentional evolutions to implement guidance from placemaking experts. Architect Maurice Cox, formerly the NEA's director of design and Mayor of Charlottesville, VA, inspired participants and heavily influenced the direction the project would take. Through a kick-off event held in collaboration with Houston Arts Alliance, the Southeast Houston Arts Initiative hosted Maurice Cox for a widely attended public discussion on creative placemaking and Houston's creative economy. Mr. Cox also lead small seminars for Southeast Houston Arts Initiative working groups and toured the project area, sharing his ideas and observations. As Blue explained, Maurice Cox's interpretation of creative placemaking emphasized the importance of artists, architects, and design professionals working actively together with community residents and area businesses to jointly formulate a strategic plan enriched by diverse contributions and multiple experiences. Early project documentation described workshops for artists to learn about best practices in arts, design and public policy arenas, which would provide a foundation for them to develop competitive artwork proposals. The emphasis now shifted, however, from artist trainings to broader listening sessions that would allow both community members and arts and design professionals to view the area more holistically.

Joint visioning did ensue and the values that participants expressed through the process shaped the strategic plan's goals. As Peters described, whereas other Our Town grants funded specific projects, for Southeast Houston Arts Initiative "there was an intention to listen and find the project." The strategic plan's overarching theme of healthy connectivity is what the extensive community explorations led them to. In July 2011, Blue described the project's goals as a process to explore "how art, performing arts, new media, historic elements, green technology, and a main street concept can work together to support the city," – note that there is actually no mention of health. One year later she reflects that:

We found that the community wanted to address health, wellness, nutrition – the fact that's it's a food desert... How I'm looking at art and design now deals with the elements that community wanted to deal with versus me putting up a modern sculpture because the artist is a world-class artist...My understanding has shifted as a result of being in the community and seeing what they need. My original choice has been broadened and taken in a new direction as a result of the interactions.

Professor Blue's curiosity and worldview, however, still infused the project. Her tendency to seek out and understand big-picture, holistic connections was one influence in ultimately broadening the project area beyond the Park at Palm Center's immediate vicinity. It ultimately included linkages and connections to MacGregor and Nelson parks, area schools, light rail and bus connections, and Brays Bayou and its planned 31 miles of bike/hike trails.

In conclusion, Southeast Houston Arts Initiative's local context, key individuals and institutions, resource availability, and iterative learning all influenced how the initiative developed and its main activities and outcomes. The effort took place in Houston, where numerous authorities and institutions affect land use decisions, without comprehensive zoning, and both government and citizens are characterized as reactive. Southeast Houston presented an opportunity to coordinate and enhance a myriad of impending developments, but also lacked an established identity of place and faces demographic change. Both individuals and institutions shaped the project and contributed resources. Core players included Blue, the University of Houston, City of Houston, Spillette, residents active in civic club leadership, and volunteer technical advisors. Reductions in funding, shifts in partners' geographic focus, iterative learning, and the passions and interests of project leadership all contributed to shifts in the project's scope and direction. The result was a planning process that included numerous working groups, listening sessions, seminars, a survey, field trips and tours, reports on architectural history, and a community celebration. Concurrently, it supported three works of art for the Park at Palm Center and the adjacent community garden, with installations anticipated for early 2013. The initiative's major output was its strategic plan that emphasizes healthy connectivity through a bike/hike trail uniting the area's parks and transit connections, and new spaces for cultural programming and art and media installations.

Initial Impacts

Though the strategic plan's ink is not yet dry and the artwork installations have yet to occur, interview and survey findings suggest that the planning process and artwork development both generated noteworthy initial impacts. The planning process helped expand thinking about art, design, and the possibilities of creative placemaking. It also deepened civic engagement, by encouraging residents to help shape their own environment. Lastly, it fostered interaction among community members; in particular, it worked to break down institutional and professional/lay-person silos. The development of the artwork provided University of Houston students and faculty and an emerging artist with unique and valuable experience. In addition, the demonstration platform sparked interest in simple outdoor kitchens becoming a model for Houston community gardens and provided park users with a custom enhancement without its full cost. Creators expressed optimism that, once installed, these artworks will increase residents' investment in the park, promote gardening and nutrition, and provide the park and community garden with a compelling, interactive hub.

It is far too early to pass final judgment on the Southeast Houston Arts Initiative. As outlined in application materials,⁵ the NEA offers the following as examples of desired long-term livability outcomes: growth in overall levels of social and civic engagement; arts- or design-focused changes in policies, laws, and/or regulations; job and/or revenue growth for the community; and changes in in-and-out migration patterns. Even at this early stage, evidence suggests that the initiative has deepened levels of civic engagement. Ultimately, the greatest tests will be to what extent progress can be made towards implementing the vision outlined in *Pathways to Southeast Houston's Future*, and, in turn, whether or not those strategies advance livability outcomes and/or the Southeast Houston community's priorities of personal and environmental health and wellness.

The Planning Process -

Expanded Thinking

In our survey to participants of the Southeast Houston Arts Initiative, over 90 percent of respondents agreed that its public events helped:

- Expand knowledge and thinking about a range of important topics
- Inspire and spark community members' imaginations about opportunities
- Community members, and arts and design professionals generate creative ideas for improving Southeast Houston (Table 1).

In its lessons learned, *Pathways to Southeast Houston's Future* asserts, "Art is more than statues and displays." It explains how Southeast Houston Arts Initiative participants now perceive that a variety of artistic disciplines, design, and cultural and environmental assets can each help express a place's cultural aesthetic, and historic character.

Interviewees further illuminate how community dialogues, throughout the process, and the exposure it offered to leading thinkers helped expand perspectives on art and creative placemaking:

It gave people an opportunity to change perspectives. Placemaking has the potential to ask people what they want to see. People are really being asked directly, more than just in a survey. Non-art goers got to participate in that process as well.

- Karen Farber, Cynthia Woods Mitchell Center for the Arts

The basis of making the place – it's not about typical wide streets and banners on their flagpoles. Culture is the important element and ingredient of placemaking, not just the hard brick and mortar stuff...It has less to do about potholes and deficiencies in terms of infrastructure, and more about people themselves. – Keiji Asakura, Asakura Robinson

What placemaking is was totally new to me. I had no idea it existed. It's finding an area to bring attention and connectivity to, reminding people of the roots and exploring how to improve its future. It's brining people together that normally don't see each other. It's a community builder.

- Breanna Cotton, Southeast Houston resident (age 18)

Empowering Residents to Shape Their Environment

Though it's a tough, long hill to climb, the Southeast Houston Arts Initiative also advanced civic engagement; specifically, it helped shift Houston's status quo to increase citizen involvement in land use change. Asakura, for one, sees potential that the experience in Southeast Houston might fuel similar shifts throughout the city. He states, "I'd like to somehow change the whole culture in Houston, so that people would take care of their own neighborhoods...That's the bigger challenge. If we make one little community successful, we can use it as an example to change minds in city hall."

TABLE 1: Evaluation Survey Results: Benefits of Southeast Houston Arts Initiative public events	Ï
The events helped	Respondents selecting agree to strongly agree (%)*
inspire and spark community members' imaginations about opportunities for Southeast Houston.	97
community members, artists, designers, and/or architects generate creative ideas for improving Southeast Houston.	94
expand knowledge and thinking about a range of important topics for Southeast Houston.	91
empower the Southeast Houston community through increased awareness about important issues.	84
empower the Southeast Houston community through increased awareness of resources that could help them achieve their goals for community improvement.	81
designers and artists understand residents' perspectives.	81
foster new connections between artists, architects, design professionals, new media practitioners, residents, and business people.	78
provide artists, designers, and/or architects with opportunities to learn new skills and ways of working.	71
residents understand designers' and artists' perspectives.	71
ensure that the larger creative placemaking strategic plan reflected the priorities of the Southeast Houston community.	70

*Based on a 5-point scale: strongly disagree, disagree, agree, strongly agree, no opinion. Source: Survey on Our Town Southeast Houston Public Events.

Survey and interview data suggest that the process made good strides towards connecting residents to knowledge about local assets and planned infrastructure change, and planted the seed in their minds that they can influence their environment. Large majorities of survey respondents perceived that the process' public events helped empower the Southeast Houston community – 84 percent through increased awareness about important issues, and 81 percent through increased awareness of resources that could help them achieve their goals for community improvement (Table 1). Participants valued these offerings and wished that even more community members might have benefited from them:

Those forums where she brought together panels from city...were phenomenal. I learned a bunch from those. I just wish more people would have been invited and earlier in advance.

- Carrie Schneider, independent artist

I was made aware of the new community garden and outdoor kitchen in the Palm Center, as well as the new library...[and] the light rail system culminating at the Palm Center...But, I do not think that the residents of this area are aware of the total picture, just seeing the streets torn up and construction going on. This neighborhood is a place where the residents are 70 years and over. They are usually more occupied with day-to-day living, and there is no outreach to make them aware of possible new opportunities.

- Survey respondent, Southeast Houston business leader

In a city where both citizens and government officials are characterized as more reactive than pro-active, the progress achieved through Southeast Houston Arts Initiative should be celebrated. As Spillette explains:

[Community members'] thinking used to be, 'Well what are other organizations going to do for us?' Now they understand that they have to be the ones that have to go out and get stuff done...In Houston, both government and citizens are typically reactive. Not that there haven't been citizens in the past that have pushed for change, but to do it on a big scale – 'Yeah, we're going to take on this challenge ourselves.' Now it's more pervasive.

To put this into context, Kemp was blown away by "the passion people in Houston have for changing their own environment." He reflected that he did not think that he could get people in his own LA as mobilized or as vocal.

Breaking Down Silos

Connecting fragmented sectors and institutions and bridging lay-people with arts and design professionals represents the initiative's other major initial impact. As artist liaison Cedric Douglas stated, "It brought people to the table who had not been communicating – people who had been working in their own islands, working in isolation...It brought a wide swath of the city and local community together for a first conversation; that first moment of breaking bread."

Survey results support these observations. For example, 78 percent of respondents indicated that the initiative's public

events fostered new connections between artists, architects, design professionals, new media practitioners, residents, and business people. Eighty-one and 71 percent, respectively, of respondents agreed that the events helped designers and artists understand residents' perspectives and vice versa (Table 1). As with residents' empowerment, interviewees also spoke to the need to sustain and expand this work. Minnette Boesel, the mayor's assistant for cultural affairs said:

[Southeast Houston] has all these developments: the new library, the new Y, KIPP Academy, METRO. It didn't seem like people were talking to each other very much...It's almost a gift to the city to be able to forge this kind of a dialogue, to have these partnerships made and people speaking together...It's a question of just keeping it going.

Artwork: Anticipated and Achieved —

Though not yet installed, the initiative's leaders and artworks' creators expressed high expectations for these artworks' impacts, and spoke to benefits that the individuals directly involved had already experienced.

They expect that the demonstration platform and Sun-Stop Para-Sol Solar Art Shed will serve as focal points for the community garden, and help advance interest in gardening and healthy eating. As Spillette described:

[The demonstration platform] is just one structure, but it's outside of just the plants growing in the ground. Through it's graphics and the design of the shed itself and the online aspects, it will definitely broaden people's perspectives on the way health, wellness, and nutrition can be thoroughly embedded in the environment.

With excitement, Asakura explained that he sees strong potential for the demonstration platform to become model throughout Houston. Representatives from Texas Southern University, involved in community garden conversions, recently approached him to see how they might emulate this idea of including an outdoor kitchen and teaching tools in their projects.

The demonstration platform and solar art shed appear to be a win-win for the students, professors, landscape architect, city, and OST/Almeda Corridors Redevelopment Authority. Asakura praised the faculty and students' involvement, specifically their energy and follow through, and is eager for future collaborations. Houston's Public Works Department estimated that the cost of acquiring a similar custom structure would have run \$100,000, and consequently, the likely alternative would have been to buy a pre-fabricated piece off the shelf. Because University of Houston faculty and students designed and fabricated the structure, the City, Redevelopment Authority, and park users receive the value of the custom design and enhancements without the full cost. The University of Houston undergraduate students gained deep and unique experience. The graphics communication students working on the online educational games received consultations via Skype throughout the semester from Robert Miles Kemp, an LA-based pioneer of interactive architecture (a practice that explores new ways to combine digital and



University of Houston architecture students learn fabrication techniques for the demonstration platform. Photo courtesy of Patrick Peters.

physical worlds and promote dialogues between people and architecture and people and each other). Blue recounts that they ended up designing 17 different games, going above and beyond the call of duty. Four architecture students, none of whom had any real background in building or technical drawing, worked particularly hard to see the project through the fabrication stage and to produce the companion project booklet. For their efforts, the eight graduating architecture seniors won a prestigious design award juried by professionals outside the university – the only collaborative project awarded.

Schneider's *Community Print Path*, if approved and funded, will invite exchange, by letting people "walk a mile in each others' shoes" through the audio tours, and increase community members' investment and pride in the park. "People will have a literal physical investment," Schneider explains. "They'll be able to point and say, that's my footprint. That's my impression in this place."

Schneider, an artist early in her professional career, also received valuable experience working with a public agency and benefited from mentorship. As Asakura explained:

We helped Carrie with turning her vision into something workable. Just because you're an artist doesn't mean you're well versed in public art. There are lots of issues – from safety to wearability, to maintenance...Any artist that goes into that arena of public art gets that scrutiny from agencies – is it safe, maintainable?

The Southeast Houston Arts Initiative's initial and anticipated impacts provide a promising foundation from which to build. The planning process empowered community members to shape their own environment; expanded thinking on the role of arts, design, and creative placemaking; and broke down institutional silos and fostered new interactions between lay people and professionals. The artworks should increase community members' investment in the park and advance interest in gardening and healthy eating, while providing compelling, interactive hubs for the Park and its community garden. Organizers and community leaders can build on this momentum as they work to advance the strategies outlined in *Pathways to Southeast Houston's Future*.

Strengths, Challenges and Lessons Learned

A primary motivation for this evaluation was to analyze what was most effective about the Southeast Houston Arts Initiative's initial foray into creative placemaking. What challenges did the initiative face and how were they met? Project leaders sincerely want to continually improve their own work, and bravely decided to offer their experiences up as a case study, so that other people interested in pursuing or funding creative placemaking efforts could also benefit. Along the same lines, many of the people we interviewed pinpointed factors that will help or hinder the strategic plan's likelihood of implementation – in part or in full. We share those opportunities and threats to make them more widely understood.

In terms of what the Southeast Houston Arts Initiative did most effectively and assets successfully leveraged, numerous interviewees attested to:

- The initiator's determination, resourcefulness, and ability to connect people and cultivate new opportunities
- Connecting Southeast Houston to inspiring thinkers and practices from around the country
- A commitment to community empowerment
- The participatory community celebration event
- A plan that reflects community priorities and spatially links strategies and assets

The project navigated many challenges and will continue to do so moving forward. These include:

- Funding
- Communication: struggles to convey objectives and scarce resources
- Community engagement:
 - · Engagement of Latino residents, youth, and renters
 - · Lack of existing passion for the Park at Palm Center
 - · A need for tangible outcomes to sustain interest
 - Making the case for art or creative placemaking amidst pressing infrastructure and economic needs
- Difficulty clarifying and funding artists' roles and sustaining their involvement
- · Mixed success leveraging institutional partners and stakeholders
- Implementation

Below, we elaborate on these strengths and challenges. Subsequently, we draw out recommendations for how the Southeast Houston Arts Initiative can learn from these factors and strengthen its work moving forward.

Strengths -

The Initiator: Connector, Cultivator of Opportunities, Determined, Resourceful

As Ann Markusen and I observed in our analysis of 14 case studies in *Creative Placemaking*, a 2010 white paper for the NEA's Mayors' Institute on City Design, successful initiatives all relied upon innovative initiators with vision and drive. As with those, much of the character, direction, and success of the Southeast Houston Arts Initiative hinged on its initiator, Professor Carroll Blue. Without Blue's involvement, the project would not have happened. Her interests in new media and inclination to view holistic/big picture connections permeated the project. Her commitment to empower the community and let their priorities shape the vision, shifted the project's focus considerably. As a respected community member, she had entrée and was able to leverage trust. Blue's determined and resourceful nature, and her ability to connect people and cultivate new opportunities, stood out as some of the initiative's greatest assets.

Blue's determination and resourcefulness fueled much the initiative's momentum. She secured over \$80,000 worth of funds for the project – \$50,000 in individual donations, \$15,000 through her non profit, The Dawn Project, and \$16,500 from HARC. Spillette explained that Blue's dedicated and successful fundraising has completely changed his outlook on funding prospects. "Carroll has been so good at scrounging for money everywhere and being completely unafraid to pursue funds," he said. "Fiscal resources are always a challenge, but if you've got good people with good ideas, then you can overcome that." A number of interviewees described Blue as relentless in her efforts, which they viewed as a strong positive asset.

By strategically linking people, Blue also helped propel new opportunities. For instance, to develop a youth-led blog and community mapping project, BayouVoices links a home schooler, Jack Yates high school students and teachers, adult area residents, the Third Ward Sustainability Project, and HARC.

Blue also took it upon herself to cultivate relationships with national experts and connect Southeast Houston to resources from outside the area. For example, early in the process a small delegation traveled to California where they attended a seminar on youth involvement in urban planning. After seeing an impressive exhibit at the Los Angeles' Holocaust Museum, Blue reached out to its designer, Robert Miles Kemp. Kemp went on to visit Houston, and offered a seminar to artists and design professionals on interactive architecture. Via Skype, Kemp coached University of Houston students over the course of a semester as they designed online educational games on gardening, nutrition and personal wellness. He stated, "Because of her passion - my door is wide open. I told her that I will help anyone in any way, and not be financially compensated. I think a lot of people feel the same way." Most recently Kemp consulted with artist Carrie Schneider about ways in which she might inexpensively obtain a mobile app to increase access to her audio tours, Hear Our Houston.

Connecting to Inspiring Thinking and Practices from Around the Country

One of the most effective ways in which the organizers built understanding of and support for creative placemaking, was by pulling in inspiring thinkers and practices from around the country. The Southeast Houston Arts Initiative brought in three national experts to share their approaches to creative placemaking and design: Maurice Cox (an architect and formerly the Mayor of Charlottesville, VA and NEA director of design), Robert Miles Kemp, and Cynthia Nitkin of the New York City based Project for Public Spaces. Small delegations also traveled to conferences and seminars in California, New York, Ohio, and Maryland. They shared the lessons they learned about effective approaches to placemaking with the Southeast Houston community. Blue and Douglas also searched the Internet for reports and videos on creative placemaking and shared these resources to boost participants' understanding.

The project organizers viewed creative placemaking as unchartered territory for Southeast Houston. This propelled their efforts to glean some assemblage of roadmaps from others' experiences. In May, Blue jokingly reflected that, "I am really learning a lot from this whole new process of creative placemaking. Nobody else knows what they're doing either." Blue wanted to provide opportunities for participants to learn from and be inspired by "best practices." The organizers encountered some resistance to outside experts. For instance, Jason McLemore of the Greater Southeast Management District stated, "It doesn't help me to go on and on about what worked in LA or Philadelphia. It may have worked there, but it's not Houston." However, 77 percent of survey respondents agreed that the placemaking seminars exposed the Southeast Houston community to new thinking from national experts. In particular, numerous interviewees found the Maurice Cox panel discussion, seminars, and site tour to be of great value:

I thought it [the Maurice Cox presentation] was real beneficial, hearing the kinds of stuff that he did. He talked about the political process evolving. He's a mayor and an architect that can see it.

Anonymous interviewee

The most important direction change, from my perspective, came to be the influence of Maurice Cox... his thinking and enthusiasm for a work of art not to necessarily be an object that is provided by a person who calls himself or herself an artist, but that a careful design of an environment can be a work of art. – Patrick Peters, University of Houston

Commitment to Community Empowerment

Although the project benefited from a strong initiator, it also emphasized a grassroots process dedicated to empowering residents and workers of Southeast Houston to shape a vision for its future. Several interviewees commented with pride on the grassroots orientation of the Southeast Houston Arts Initiative:

The engagement...was about the best I've seen in terms of getting people to dialogue with each other and communicate and reaching out...We've all seen studies where people are talked to or at, but it should be bottom up. – **Minnette Boesel**, *Mayor's Assistant for Cultural Affairs*

[It gave] the residents, the people, the power...so that they could help themselves, and that their own creative effort...could add to bigger things in making their neighborhood more interesting.

– Keji Asakura, Asakura Robinson



Owner of Sunshine Health Food discussing nutrition at the Community Celebration Event. Photo courtesy of Emily Peacock/TLC2.

They were trying to give a foundation to that community to hand it back to the community – hear what you want and hear guidance from consultants on what you have to do to achieve it. They were successful at that.

– Matthew Lennon, Houston Arts Alliance

Community engagement was one of the most extensive accomplishments. A project idea came out of, organically arose from, the influence of these listening sessions.

- Patrick Peters, University of Houston

The strategic plan and project organizers also describe the promising momentum made transitioning leadership to a small cadre of community members. Blue feels strongly that the Southeast Houston community must "own" the vision and its implementation, for both ethical and practical reasons. Only shared leadership is sustainable. In December 2011, Blue joked, "I need a mommy and chicken soup because I'm going to bed. I need a rest." These community members and project organizers are in the thick of examining difficult questions, such as organizational structures, realistic expectations for a volunteer-driven initiative, and whether resources could be found to continue paid staff support. However, they have already demonstrated their commitment by giving generously of their time. As civic club leaders, they are most likely to spearhead implementation projects when those closely dovetail with the interests and needs of their designated neighborhood.

The Participatory Community Celebration

The near year-long process culminated in a community celebration; the initiative's most widely lauded offering. Fifty community residents worked with a team of 32 volunteer artists, architects, and urban planners. While feasting on food from local businesses and enjoying spoken word performances, residents generated ideas on the Southeast Houston's past, present, and future. Activities ranged from video interviews, to scans of family heirlooms, to discussions that used large-scale maps as focal points.

The event came together through the creative efforts of a number of collaborators. The Social Agency Lab, Houston



Small group discussion at the Community Celebration Event. Photo courtesy of Emily Peacock/TLC2.

Arts Alliance, and HNOMA crafted the event with the initiative's core working group. Asakura recalled, "Community celebration is what we called it. I said, 'don't call it a charrette, that sounds so boring, no one will come. Tell them that we're serving fried chicken." Through a charrette process closely following the event, a team of artists, designers, and core community participants synthesized the ideas generated during the celebration.

People prized this offering because of broad participation by community members and its emphasis on active generation through multiple creative experiences:

It was the first event where community members were becoming participants, not just resources for information, and offering wish lists. They told us their stories, memories, and what they hoped to see in the future. We were there sitting with people telling them what's out there in terms of resources and what can be done. The community really felt that this was not a standard kind of community consultation, but real activity that was generating something more than just information.

- Matthew Lennon, Houston Arts Alliance

In hindsight, the project organizers wish they hand included more interactive charrette-type events earlier and throughout the process. Participants valued what they learned via listening sessions – 66 percent of survey respondents indicated that the topics covered the most important issues facing the Southeast Houston community, and 77 percent felt satisfied with the balance between discussing current issues/needs and providing opportunities to work towards solutions. But, during the May events, Spillette heard a clear desire for more opportunities for participatory action, which he described as an enlightening moment.

The Plan: Community Priorities and Linked Strategies and Assets

Pathways to Southeast Houston's Future represents the major output of Southeast Houston Arts Initiative's planning process. The plan organizers take pride that the bike/hike trail, new spaces for cultural programming, and art and media installations all reflect the community-driven theme of healthy connectivity. By choosing to focus on a geographic

area where a number of major, but hitherto uncoordinated, physical developments are rapidly coming on line, community members and project organizers capitalized on a critical opportunity to explore ways in which these assets might be enhanced and connected. By using GIS mapping, the organizers newly visualized the ways in which these developments could be enhanced and existing shortcomings. Patrick Peters describes that the bike/hike trail strategy:

...takes advantage of things already there that are good, like the three parks themselves, and address shortcomings of the situation...The two schools, the public library, and the new YMCA – the light rail is more than a quarter mile away from all of them. Walking a quarter mile in Houston in the summer is a problem...So we asked, what is it that we can do to fix the problem that has already happened, because the light rail not going to move...Light rail gives the illusion of access without pleasant access. Our proposed bikeway between the parks, and the walkway from the station to library and Y, attempts to ameliorate that.

In sum, the Southeast Houston Arts Initiative capitalized on a number of strengths. Numerous interviewees counted the initiative's community celebration event as a highly effective offering. They credited the project organizers with a sincere commitment to community empowerment. The resulting strategic plan reflects community priorities and spatially links strategies and physical assets. Blue's determination, resourcefulness, and skills at connecting people and cultivating new opportunities all enhanced the project. She helped introduce Southeast Houston to inspiring thinkers and practices from across the country, thereby broadening perspectives and enhancing their own work. We next turn to the challenges the initiative already faced and those on the horizon.

Challenges -

Funding

Blue struggled to align financial resources with ambition, throughout the Southeast Houston Arts Initiative's inaugural planning year, and this difficult work will only continue into the implementation phase. As Patrick Peters described, "The first challenge was getting our funding cut in less than half...There is no way that you can do the same idea with less than half the funding. You have to reboot and find a credible way of doing it."

Not only did the initiative receive only 40% of the amount they requested from the NEA, but the University of Houston also allocated 25% for indirect costs. This is the University of Houston's federally negotiated non-research rate for indirect costs, and its \$150,000 in-kind contributions of faculty and staff support far exceed this amount. However, though typical for universities, this percentage is high for the non profit arts and cultural world. For instance, an area grantmaker considers 10-17% reasonable for administration. The initiative suffered another blow when a third of Houston's planning department was laid off due to severe budget cuts, which meant that it could not provide the in-kind support initially envisioned. One steering committee member summed up these challenges: "They are all doing the best they can with what they got – it's a little petty cash when whittled down."

Project organizers resourcefully fundraised to augment resources for the planning process and are aggressively seeking funding prospects to incrementally implement the plan's strategies and continue this work. With tenacious persistence, Blue not only scaled back the project to match reduced funding, but also successfully raised an additional \$50,000 from individual donors and \$16,500 from HARC. Moving forward, grant proposals have already been submitted to the National Park Service and Innovations. Networking meetings with stakeholders and new organizations have pointed out other funding prospects and possible fiscal sponsors. One participant suggested that the initiative might spearhead an effort to lobby the city to dedicate a percent for art from horizontal public capital improvement projects (highways, bikeways, etc.), in addition to the current 1.75% allocation from buildings.

Communication: Struggles to Convey Objectives and Limited Resources

The greatest challenges for the Southeast Houston Arts Initiative organizers and participants revolved around communication. In both March and July, interviewees voiced that planning process' objectives had not been clearly conveyed and that specific communication pieces (such as the website or a "leave behind" flyer) came on too late in the process or were missing entirely. Through our interviews and focus groups we learned that even the most heavily involved community members weren't fully aware of the extent of activities falling under the Southeast Houston Arts Initiative umbrella. The causes for these shortcomings include the shifting scope of the project itself, financial constraints, and the project organizers' individual communication strengths and weaknesses. As constructive criticism, stakeholders suggested that their continued involvement would be more readily facilitated, if the plan included clearer deliverables and specifics on timelines and funding sources. Both project organizers and participants also pointed to better communication as one way that community engagement efforts could have been strengthened.

One reason that community participants, stakeholders, and project partners struggled to clearly understand the project's objectives was the fact that the scope and activities evolved so considerably. What the initiative was called, the names and compositions of working groups, and terminology around the plan itself changed throughout the process. The Third Ward Arts Initiative became Our Town Southeast Houston and is currently called Southeast Houston Arts Initiative.

The process involved 11 different working groups or categories of people. Many were short lived, though groups merged and individuals continued to participate in new or different working groups. Trainings for artists and design professionals evolved into learning sessions, ultimately called listening sessions. The plan has variously been referred to as a vision plan, a public spaces enhancement strategy, and a creative placemaking strategic plan. The effort is characterized as both a research study, with Professor Blue serving as its principal investigator, and a creative placemaking planning initiative. Although the project's evolutions dictated many of these changes, the lack of consistency challenged participants:

The thing that I heard people get frustrated with was that it was not very clearly organized or communicated what anything was...It wasn't that people didn't understand creative placemaking; they didn't understand why they were at meetings. The project was so broad in scope, so far reaching, touching on so many different areas. Sometimes it was not clearly or specifically communicated what was being asked of participants. In some cases, the solution was to make it even more complicated or try it again with new people.

Anonymous interviewee

I don't understand what they are trying to accomplish... It used to be all about new technology in the park...You started the project with a certain logic line because of the park; then it was taken away. You can't just go global in its absence...If they were just trying to get people together it was great! But beyond that, I don't know.

Jason McLemore, Greater Southeast Management District
 Limited financial resources also affected communication.

The original grant proposal to the NEA indicated that the University of Houston and City of Houston would provide marketing resources and that the initiative would retain a parttime public relations person. The proposal budgets, however, did not include a specific line item for the PR person, so the intention was never for the University of Houston to make a salaried hire. Neither was this position filled as a consultant, perhaps due to the reduced grant award. Throughout the course of the project, the University of Houston Texas Learning & Computation Center did provide marketing services, including editorial support, photography, videography, and graphic design. However, internal restructuring and budget cuts caused some disruption and concern for project organizers that the level of support might not be sustained though the project's completion. Project consultants Steve Spillette and Gwen Fedrick, who joined the project in

October and February, respectively, lent critical support maintaining sign-in sheets at events, and sending out email announcements to a growing list, but neither offered specific PR, or web or graphic design expertise. Breanna Cotton, a home-schooled high school student, currently serves as the social media coordinator, with Facebook and Twitter accounts activated in April and June 2012. The project's website only went live in May 2012, through Krist Bender's in-kind contributions. Currently, the website does not contain links to many of the valuable and impressive resources developed through the process, including the architectural history reports on MacGregor Park and Palm Center, and the elegant brochures on the demonstration platform and its educational panels and online games.

Working within a constrained budget, the project organizers brought to bear their own communication skills. Interviewees credited Blue with dealing directly with interpersonal tension and maintaining connections to key stakeholders. In keeping with Blue's background as a filmmaker, the project also innovatively used video to drum up interest in the community survey for the Park at Palm Center, to showcase the personal storytelling that occurred during the community celebration, and through the BayouVoices blog. However, the project organizers' writing styles are not naturally clear or concise. This made the written pieces produced (grant proposals, update documents, and the plan itself) more difficult to absorb. In March, Boesel offered this feedback:

The message is not coming across clearly. [The project organizers] understand it intuitively, but it's hard for them to communicate and explain the basics. It needs to be clear and concise. Not this philosophizing, but get to the point.

Some interviewees familiar with the draft/summary version of the plan offered constructive criticism that it lacked specificity on how to advance the strategies presented, such as detailing cost, timeline estimates, and funding prospects. Boesel offered extensive feedback at the end of the process to help the organizers generate a short, bullet-pointed draft summary, suitable for city council members. Clear and specific deliverables would help stakeholders renew their commitment:

TABLE 2: Evaluation Survey Results: Suggestions for improving Our Town Southeast Houston public events

Respondents selecting very important-above neutral (%)*

	Respondents selecting very important above neutral (70)
More use of social media to continue dialogue	82
More discussion between audience members and presenters	81
More artist-led interactive experiences	75
More posting of content on a website/blog	75
More hands-on projects	74
More discussion among audience members themselves	63
More inspiring venues	45
More take-home materials	44
More discussion among presenters	43

*Based on a 8-point scale: not important (1), neutral (4), very important (7), and no opinion. Source: Survey on Our Town Southeast Houston Public Events.

Deliverables would help me understand these core activities...[and] would help with HNOMA's continued efforts.

- LaTanya Stevenson, HNOMA

If they can define their needs in clear terms with a plan that has real deliverables, then Houston Arts Alliance can assist them in helping make it happen. I was trying to show them politics of art and placemaking. They need to develop a language that's clear that they can use with city council and district development people – what they need and why it's feasible.

- Matthew Lennon, Houston Arts Alliance

Both the participants and project organizers also acknowledged that more robust use of communication tools would have greatly aided community engagement. Forty-three percent of survey respondents indicated that a lack of awareness of other events discouraged them from attending more. When asked for suggestions on what would improve events, survey respondents voiced the most enthusiasm for more use of social media to continue dialogue (82 percent). In addition to social media, 75 percent of survey respondents suggested that more posting of content on a website or blog would improve Our Town Southeast Houston events (Table 2). Artist liaison Cedric Douglas wished for a website, with a visual timeline, that would serve as a centralized place where a new person could readily understand what had been accomplished already, outstanding action steps, and how he or she could plug in. In the plan's lessons learned, the project organizers reflect that:

Meeting face-to-face with "strangers" without a website, business card, or other leave-behind collateral diminished our outreach efforts. Without a branded identity, we were not effective at involving businesses in the area and the general public apart from those involved in civic clubs. Young people use social media to communicate. We needed to employ more of those channels along with a vibrant and dynamic website.

Community Engagement

Even with the Southeast Houston Arts Initiative's clear commitment to grassroots community empowerment, they faced challenges with community engagement. Certain residents groups including homeowners, African-Americans, and leaders of civic groups visibly participated, whereas the initiative had less success involving Latinos, youth, and renters. All planning efforts face challenges actualizing meaningful public participation, and many interviewees credited the Southeast Houston Arts Initiative's successes. The initiative's community engagement efforts faced unique obstacles including lack of existing passion for the Park at Palm Center, difficulties sustaining interest through tangible outcomes, and making the case for art or creative placemaking amidst pressing infrastructure and economic needs.

Engagement of Latino Residents, Youth and Renters

Despite the accolades that the initiative received for its commitment to community empowerment, both project organizers and participants recognized they had not adequately engaged some segments of the community. Spillette acknowledged that, "In terms of involving older, long-term African-American residents, we did really well. Schools, churches, and Hispanic residents, we did not do so well. We had virtually no participation by Latinos. This will continue to be a challenge." Survey findings further illuminate this characterization. Over 90 percent of respondents agreed or strongly agreed that the initiative's events successfully engaged African-Americans, representatives of civic clubs, and professionals working in architecture, design, or planning. In contrast, 11 percent, 10 percent, and 7 percent of respondents strongly disagreed that the events successfully engaged renters, Latinos, and youth/young adults, respectively (Table 3). Interviewees both praised the attendance and diversity at meetings and offered constructive criticism and feedback on groups that were not adequately represented:

It was very successful in terms of community meetings. I saw people I had never seen, and these meetings were very well attended. That was a great success. They even got people out in evenings.

- Jason McLemore, Greater Southeast Management District

TABLE 3: Evaluation Survey Results: Diversity of Participation in Our Town Southeast Houston Public Even	its	
Please rate the relative strengths and weaknesses of Southeast Houston Our Town's events with regar to public participation. The events successfully engaged	ds Strongly Agree to Agree(%)*	Strongly Disagree (%)*
African-Americans/people of African descent	93	0
representatives of civic clubs and self-improvement groups	93	0
professionals working in architecture, design, or planning	90	0
artists	73	0
homeowners in Southeast Houston/Greater Third Ward	72	0
older residents and seniors	72	0
representatives of community schools and other civic institutions	69	0
leaders in the Southeast Houston/Greater Third Ward business community	69	0
government officials	63	4
youth/young adults	60	7
faith communities	41	0
people of Latino, Hispanic, or Chicano racial/ethnic identities	34	10
renters in Southeast Houston/Greater Third Ward	29	11

*Based on a 5-point scale: strongly disagree, disagree, agree, strongly agree, no opinion. Source: Survey on Our Town Southeast Houston Public Events.

The same people are at every event. The elderly and youth are underrepresented. Some voices are missing... We need to take the meetings to different venues to get different people. Hold them in school cafeterias, at PTA meetings, the offices of civic clubs...We need to get people who don't go to meetings involved.

- LaTanya Stevenson, HNOMA

I don't think we reached the community...The park was designed for the apartments next door, and they have not been involved in this process at all.

- Dr. Teddy McDavid, OST Community Partnership

The fact that both the project organizers and core working group members are already aware of these engagement shortfalls bodes well for their ability to turn the ship. Fedrick plans to renew community engagement efforts this fall, with the support of two graduate social work students. The project organizers see expanded partnership with area schools as a promising pathway to reach the Latino community. The plan also refers to recruiting a youth/young adult champion to spearhead outreach to young adults and families.

Uphill Battle to Ignite Passion for the Park at Palm Center

A perceived lack of awareness and existing interest in the park also hindered the Southeast Houston Arts Initiative. For example, only 44 percent of respondents from the Park at Palm Center Community Survey were aware of the park before the survey. The initiative focused on the Park at Palm Center, in large part, because the matching funds supplied by OST/Almeda Corridors Redevelopment Authority were dedicated to that site. The selected project area was also a logical choice because it strategically encompassed major development projects. Some community residents, however, struggled to understand why this area had been singled out. As Dr. Teddy McDavid, an active resident leader, explained, "This community is focused on MacGregor Park. It always will be...All of a sudden Palm Center Park was introduced, but there was no community support to generate this idea. 'Why was this money not used for MacGregor Park?' is a common question." The strategic plan successfully addresses this concern through an emphasis on connectivity - its main proposal of a three-mile bike/hike trail links the Park at Palm Center to MacGregor Park, as well as Nelson Park, the Brays Bayou trail system, and major light rail and bus stops.

Sustaining Interest Through Tangible Outcomes By some measures, the initiative's planning timeline was extremely condensed, however, many interviewees pointed to the need for participants to see outcomes, even if just incrementally, to sustain their engagement:

People attend sessions but still have not gotten a deliverable. They need a visual deliverable for what came out of the charrettes, so they can see the visual/physical benefits...The more we drag them [the community] to meetings, the more they will get tired if we don't give them anything tangible.

LaTanya Stevenson, HNOMA

They have to move to that activity phase, because if they don't, people will lose interest. People will engage if there's something to engage with. If not, then they focus on the laundry, food, and who is taking care of the kids. – Matthew Lennon, Houston Arts Alliance

These quotes, from July interviews, to a large extent reflect that participants are hungry to see the fruits of their labor – the plan and signs of its implementation – after a long, period of engagement. Fortunately, *Pathways to Southeast Houston's Future* includes maps and renderings by landscape architects to help participants conceptualize the possibilities. Next steps outlined in the plan include a temporary bike lane/ farmers market demonstration project to stimulate peoples' imaginations to how these elements would function and enhance their environment. In retrospect, the project organizers also wished they had included more generative events and incremental projects earlier and throughout the process.

The Hierarchy of Needs: Struggles to Make the Case for Creative Placemaking and Art

Project organizers also faced challenges getting community members excited about the creative placemaking effort. Families' needs just to pay the bills, and concerns about crime, small business retention, and shoddy infrastructure took precedence. Forty percent of survey respondents indicated that competition for time, due to work and family commitments, deterred them from participating in more of the process' public events. Resident Cean Cotton explained, "If I am concerned with employment and kids, I am more concerned with survival, not a park. Many people just don't have the energy to take part in this." All participatory planning processes face similar challenges around sustaining interest and engagement. For creative placemaking efforts, however, this may be exacerbated, if the public is used to thinking about arts and cultural assets as a frill or window dressing.

In a particularly extreme example, in early January 2012 Southeast Houston sustained severe flooding, due to heavy rain, construction and a blocked drainage system. Blue relayed in an email, "I do not have a clue as to handle this, as our public art installation-related concerns are soooo secondary to this crisis in this amazingly underserved community. People want things fixed and don't have much time to consider creative placemaking."

Creative placemaking, with its emphasis on enhancing livability, can very much complement and encompass "essential needs" concerns. However, Blue and the other organizers understandably felt as though they were in unchartered territory, as they investigated and tried to convey how arts and cultural assets can effectively advance infrastructure deficiencies. Blue describes how they responded to these challenges by broadened their scope and working understanding of creative placemaking:

The community said, "To hell with art. We want to figure out how to deal with aging and decaying infrastructure. How do we get crime off the streets, bring businesses back in the community, and get young people back in our communities?"...Yes, it's nice to have artists and architects come in and design something, but if the infrastructure is rotted and useless, then you have to deal with infrastructure – we're attempting to address some of those more larger, more pressing issues.

The strategic plan's lessons learned assert that "art is more than statues and public displays" and that "art is an innovative community development tool." Participants in the Southeast Houston Arts Initiative now perceive that a range of artistic and cultural expression and disciplines play valuable roles in expressing the cultural, aesthetic, and historic character of a place. Tools such as digital mapping, storytelling, and educational games and resources can aide empowerment.

Artists: Difficulty Clarifying and Funding Roles and Sustaining Involvement

Although a filmmaker initiated the Southeast Houston Arts Initiative, project organizers faced ongoing challenges to conceptualize artists' roles, and recruit and sustain their involvement. Through an iterative process, the organizers' interests in what artists might offer, and what the project might offer them, shifted. Reduced funding complicated what organizers could ask and reasonably expect artists to provide. Unfortunately, even beyond financial resources, a lack of clarity on what their role should be curtailed artists' involvement.

The project organizers' vision of artists' roles evolved throughout the process. For instance, Maurice Cox emphasized the importance of residents, area businesses, and arts and design professionals jointly formulating a strategic plan. Inspired by his visit, the earlier idea of offering artists a series of new media art trainings to provide them with the skills to develop competitive proposals shifted into learning sessions open to both community residents and arts and design professionals. Spillette reflects on how his own perspective changed throughout the process:

[Early in the process] I was so concerned, personally, about getting the art. I kept saying, "We need ideas for artistic end of this." Making sure that art is part of this continues to be important, but it became less of a worry. Other aspects took precedence. We have to make sure as it moves forward that art, and artists, and creative thinking continues to be part of the process. But those projects will emerge.

With reduced NEA funding, the project organizers faced resource constraints that compromised their ability to fund artists' involvement. In July, Blue reflected, "I wanted to pay artists. My challenge was that I didn't have money to pay the artists...I was embroiled in a situation, and I didn't know how to handle it." The need to stretch funding was one factor in Blue and OST/Almeda Corridors Redevelopment Authority's choice to leverage University of Houston faculty and student resources to create the demonstration platform at the Park at Palm Center's community garden. However, Blue's continued fundraising efforts from individual donors did allow the Southeast Houston Arts Initiative to pledge \$9,500 to OST/Almeda Corridors Redevelopment Authority to support

artwork in the Park at Palm Center, with Carrie Schneider's *Community Print Path* being the anticipated beneficiary.

Although residents, architects, landscape architects, and planners extensively volunteered their time at working group meetings and public events, artists did not sustain similar levels of pro-bono commitment throughout the process. Blue reflected in February, "One of my major problems is bringing in the artists into brainstorming process. They don't want their ideas stolen, and they want to get paid. If they're not going to get money at the end of the deal, then it doesn't make sense for them to do it." As the previous quote alludes to, artists face different opportunity costs and livelihood considerations than other participants. Matthew Lennon will receive the same salary from Houston Arts Alliance regardless of whether or not he provides technical assistance to the Southeast Houston Arts Initiative. Artists face a different calculus, with rates of self-employment estimated at 3.5 times those of other workers.6 As Floyd Newsum, an established artist who curtailed his involvement early in the process, explained:

I had to think about...how much money and time is it going to take to involve me. I was willing to do it if there was a budget and I knew I was going to get paid, but I had other projects in the incubator. This would pull work from those.

But even beyond financial considerations, challenges around clearly articulating artists' desired role dampened their sustained involvement. In March 2012, as part of a revamped engagement effort, Cedric Douglas became the initiative's artist liaison. Nine new artists joined the process, but questions such as, What do you really want from me? Are we making art? Helping with a charrette, or urban planning? Is this a think tank?' kept coming up. Artists came away from listening sessions unclear on whether they were really needed and what they were supposed to take away from the conversation. Because no money or materials had been provided to work within their artistic disciplines, they assumed they were not there to paint, etc. But, neither Douglas nor Blue adequately answered the question, 'What is my creative charge?'

Mixed Success Leveraging Institutional Partners and Stakeholders

As with any plan, the degree to which the strategies of *Pathways to Southeast Houston's Future* get implemented depends to a great extent on politics. Which agencies and individuals might champion the initiative? What resources might they contribute? The Southeast Houston Arts Initiative made great strides in courting the support of key public agencies and property owners in the project area. However, some critical relationships have also frayed. Some steering committee members felt that the project's scope had deviated too much from what initially attracted them and/or failed to see the community engagement process as legitimate.

⁶ National Endowment for the Arts, ArtistsInWorkforce.pdf, Research Report, Research Report (Washington, D.C.: National Endowment for the Arts, May 2008), iii, http://www.nea.gov/research/ArtistsInWorkforce.pdf.

The initiative also encountered turf issues and resistance to changing the status quo. The Southeast Houston Arts Initiative successfully employed multiple strategies to increase buy-in from stakeholders. One stakeholder/ steering committee member commented, "They actively solicit, 'Who do we need to have in the room?' as an ongoing statement; that's important." Spillette invited area property owners and key public agencies to formally participate as members of the steering/stakeholders committee. He designed listening sessions to empower the Southeast Houston community through increased knowledge about available resources, but also to deepen the stakeholders' investment in the process. By asking them to present about their work or organization, the Southeast Houston Arts Initiative would stay on their radar screen, and they would have a bit more skin in the game. They, too, could learn more about the other players in this area.

Because of these efforts and nurturing one-on-one relationships with individuals with institutional affiliations, the initiative leveraged numerous talents and resources in its inaugural year. Without connections to University of Houston faculty, the initiative would not have realized the demonstration platform or solar art shed. HARC fueled the BayouVoices project. Houston Business Development, Inc. provided critically important meeting and event space, free of charge. Boesel connected the project to movers and shakers in city hall and coached them on effective language conventions for policy makers. The highly effective community celebration employed the collaborative brainpower of the Social Agency Lab, HNOMA, and the Houston Arts Alliance, in addition to core working group members. Blue explained that partnerships mesh all of the Southeast Houston Arts Initiative's activities; each adds value that she never would have gotten on her own.

What constitutes a partner, however, is often subjective. The NEA defines partners as organizations that combine resources and work together to make the project happen. It instructs that funders should not be counted as a partner, unless they actively participate. The main partners in the original proposal included the University of Houston, City of Houston, The Dawn Project, and OST/Almeda Corridors Redevelopment Authority. The University of Houston contributed active participation through: collaborations and initiatives driven by faculty, the design and fabrication of artwork, and marketing support. At times, however, the project organizers voiced that the relationship felt more akin to fiscal sponsorship. Numerous agencies and City of Houston personnel have lent the project support, but even late in the process Spillette characterized an "official" partnership with the city as a work in progress. Blue's non profit, The Dawn Project provided her with a structure to accept funds from individual donors. When she initiated and led the project, she promoted her University of Houston affiliation more than her Dawn Project "hat." After the grant reduction, OST/Almeda Corridors Redevelopment Authority's role was much more limited, though its involvement and approval of the demonstration platform, solar shed, and the proposed Community Print Path is critical.

In draft versions of the initiative's final NEA report form, it lists 14 organizational partners. Through interviews we learned that some representatives from these organizations did not consider the degree of their individual or institution's involvement to be at a level that constituted a partner, whereas others affirmed their commitment:

I don't see us as a full partner. We were much more of a resource. I came on mid-stream. In the next [Our Town grant] round, we will probably go for the money ourselves. We're more effective at moving into project phases. It's what we do.

- Matthew Lennon, Houston Arts Alliance

Most definitely we could be a future partner...Whatever we can do to help make things happen. If we can get words out to different circles, to different people about this community, and bring outside investments in...that's where I see our work in the future.

- Keiji Asakura, Asakura Robinson

The fact that the Southeast Houston Arts Initiative organizers and some affiliated organizations are not on the same page about their involvement is of concern. Project organizers may have misconstrued future levels of support.

Unfortunately, some relationships with stakeholders and/ or partners have frayed. Some players felt the project's objectives or their roles had not been adequately articulated. Others grew disenchanted as the project evolved, and new priorities and interests overshadowed what initially attracted their involvement:

If we are talking about the park, there are a whole set of things we can talk about. It's another set of circumstances when you leave the park. We kind of felt like it was a bait and switch.

- Jason McLemore, Greater Southeast Management District

I dropped out of school, so to speak...when it didn't accomplish our interest...Once it evolved into studying and...didn't start moving towards creative engagement with people that can influence design and built pieces. – Anonymous Stakeholder/Steering Committee Member

Despite the initiative's deep commitment to grassroots community empowerment, some interviewees discredited these efforts and failed to see them as legitimate:

The end is already decided. They're just looking for community backing to say, 'Look this is what the community wanted.'

- Anonymous Stakeholder/Steering Committee Member

It was all about the park at first. Then it became huge. This is like a monster. It is all connected with money. We don't know how we, or even the community, fit in. It became someone else's vision...I don't know what's going on. Who is the big benefactor? The community got lost in the bigger picture of someone else's master plan. – **Anonymous Stakeholder**/Steering Committee Member

Although our sense is that these views stem from communication problems or frustration that the project's

scope shifted, such perceptions still jeopardize the project's standing. Organizers have an opportunity to rebuild trust and assuage these concerns.

The Southeast Houston Arts Initiative also sustained political turf issues and resistance to changing the status quo. One participant explained that, "the project area has languished, then Carroll comes in as a force of nature shaking stuff up, but not everyone likes that." For instance, the initiative had to repair relationships with a city council person after Maurice Cox criticized the site selection of the new library as not being close enough to the light rail stop. Blue puts the realities of the political system into perspective: "I've been told that if you bring in a million dollars into the community ... a politician will tell you how it will be spent." Thankfully, now project leadership has a heightened awareness of these challenges. The Southeast Houston Arts Initiative plans to navigate them moving forward by vesting both the vision and its implementation with community residents. As Blue puts it, "We want to help community residents to be able to be effective in how they operate with politicians that say the money is going to be spent this way, and get changes to happen."

Implementation

The project organizers and community leaders are now grappling with moving from concept to reality. To advance, the initiative must address who will drive the plan forward and what their capacity is. Each tangible accomplishment, however, will fuel momentum and broad based support.

The strategic plan outlines that a community-based organization conceived during the planning process will shepherd implementation and fundraising. However, the committed cadre of community leaders and the project initiator and support consultants are in the midst of growing pains as they explore how - Will Blue continue to function as a driving force for the initiative, or just provide support during a transition period? Will resources be identified to secure support staff? If not, what are realistic expectations for a volunteer-driven initiative? Wagner, a lynchpin in the community leadership group expressed her concerns, "This group may be able to supply the steam for the engine, but staff will make it happen...The organizational structure is critical to taking the ball to the end zone. I cannot commit to doing all this without staff." Lennon cautions, "The biggest challenge is going to be continuity through this... If you hand it over to group with out skills for project management and administration and the process for making something succeed, it will be a frustrating experience for those people." However, the vision of a fledgling communitybased organization advancing the plan's strategies also brings unique assets, as Asakura points out:

People resources are the most critical in making things happen – people convince city hall, convince stakeholders, and convince possible funders. It requires 10 strong people to say, "We want this." Outside people can't. I cannot say it. Well, I can but it doesn't carry. I don't live in that area. The plan's supporters only expect broad based support to increase as tangible projects come online. The project organizers plan to coordinate temporary bike trail and farmers' market demonstrations. The public will be able to experience the artwork elements at the park and community garden at Palm Center when they are installed in early 2013. Beginning this fall, other smaller scale initiatives are also coming on line. These include a landscaping intervention, tree plantings in MacGregor Park, and the revamped BayouVoices and Southeast Houston Arts Initiative websites. The latter will feature interactive GIS mapping capabilities that display plans and public construction activities.

Time will tell to what extent the plan's strategies will be realized. Critics point out that narrow street real estate, particularly on Martin Luther King Boulevard with two lanes of traffic and light rail, challenges squeezing in a bike lane. But as Farber points out, "Carroll managed to get a lot of awareness out to the city. The talking is happening... Because people are aware of it, it will last." Southeast Houston Arts Initiatives supporters see even partial implementation as an important community benefit:

Even realizing the vision with one long block could make a huge improvement to the community. If the walkway happens, from the METRO stop to the Y – the planned sidewalk improvements are minimal, just a base level. To be able to come back to that area and add layers of enhancements – culture, history, the amount of shade. All of those things will be an incredible accomplishment. – **Patrick Peters**, *University of Houston*

I think it's doable. Maybe not all the vision of bike paths and green spaces, but even if part of it's done, then I think that that's a victory.

- Minnette Boesel, Mayor's Assistant for Cultural Affairs

■ Recommendations for Project Organizers — Moving forward, the Southeast Houston Arts Initiative must successfully navigate a number of critical challenges. Below, we summarize these challenges and offer recommendations for ways in which they might be successful met.

1. Fundraising: develop infrastructure and don't just "follow the money."

Since, legally, the University of Houston is not able to serve as a fiscal agent, to be eligible for continued funds, organizers must identify a parent non profit organization, until such time as they form a unique non profit entity. Initiative leaders have already held exploratory meetings with prospective affinity organizations in the community. Secondly, while seeking resources, organizers should avoid opportunistic temptations that do not advance the strategies and values outlined in the strategic plan. Past shifts in the initiative's scope have alienated some stakeholders. Funding sources that result in significant further shifts may seriously undermine the initiative's legitimacy and local political will. 2. Invest in skilled communicators and communication tools.

Since numerous stakeholders struggled with the clarity and consistency of written communication pieces, project organizers can redress this weakness by recruiting a skilled writer/editor to the project. Similarly, they should pay attention to participant and internal feedback and prioritize the development of a vibrant and dynamic website, expand social media presence, and produce "leave behind" flyers.

3. Redress community engagement "holes" with Latinos, renters, and youth.

The yearlong engagement process has resulted in a strategic plan, which reflects community priorities. However, some demographic groups were underrepresented in the process. Moving into implementation, organizers should renew efforts to involve Latinos, renters, and youth. As the plan will be phased in incrementally, there will be opportunities to adapt it to better suit the interests of these constituents. The organizers have outlined three strategies to renew outreach efforts: engaging social work graduate students, by working through the schools, and by recruiting a youth/young adult liaison. A bilingual community organizer, that might bridge Latino and African-American communities, would strength these efforts.

4. Clarify what unique value artists bring to the initiative and pair with commensurate resources.

Since ambiguity around artists' roles and resource constraints limited their involvement, moving forward, project organizers have an opportunity to reexamine the best ways in which artists can add unique value to Southeast Houston. The plan calls for new spaces for cultural programming, including an art fair and art and media installations. However, it lacks specifics other than that it desires installations that are culturally relevant, educational, and/or extend the experience into the digital/virtual realm. Through dialogue with artists, and stakeholder organizations, including the Houston Arts Alliance and OST/Almeda Corridors Redevelopment Authority, organizers can flesh out how these installations would happen. Do area artists need additional training in creating public art and working with public authorities or is there already a thick labor pool of talented and trained artists? Will there be a competitive call for proposals? How would the works be funded, selected, and maintained? Are there future roles for artists beyond the installations, for instance helping craft demonstration projects or providing inspiration at community events? Clarifying expectations and providing even modest stipends would increase artists' depth of commitment.

5. Nurture key relationships and cultivate new allies.

Champions advance and opponents derail strategies, therefore implementation hinges on nurturing key relationships. As a project evolves, some partnerships will no longer be a natural fit and new affinities will emerge. However, parting on good terms is absolutely critical when stakeholders' institutions can block plan implementation or they have the ear of the "powers that be." Project organizers should follow up with steering committee members, one-on-one. They should ask for feedback about the project, ideas for how it could be strengthened, and if and how the goals align with the interests of that person's institution or constituents.

Cultivating new allies is of equal importance. The strategic plan identifies over 30 organizations and agencies that have potential interests in and resources to bring to bear across six different plan content areas (see pages 24-25). To advance the plan's strategies, the initiative's leaders must actively explore where synergies lie and how to identify and leverage champions.

Initiative leaders have already held numerous followup meetings, with more on the docket. Through these meetings, they can solicit plan feedback, explore how its strategies might add value to that stakeholders' institution and constituents, and discuss what roles he or she might play in advancing next steps.

6. Advance implementation by finding a viable leadership structure.

We wish to respect project organizers and core community leaders' current explorations around organizational structure, expectations for volunteer-driven initiatives, and resources for staff support. From our vantage point, however, we feel Blue's continued active involvement (beyond a transition period) may be necessary to sustain momentum. We also heed the counsel offered by interviewees that citizen volunteers may not be able to dedicate sufficient time or skills to advance implementation without the support of paid staff. A shared leadership model, does offer ethical benefits in terms of ensuring accountability to community residents and minimizing the initiator's burnout and attrition. Many non profits meet similar challenges through boards of directors that fulfill governance responsibilities and volunteer time and skills on discrete initiatives. This might be an appropriate solution for the initiative.

We offer these recommendations as insights as to how the Southeast Houston Arts Initiative might best meet its specific challenges. Below, we offer lessons learned applicable to the broader creative placemaking field.

Through our analysis of the Southeast Houston Arts Initiative's process, strengths, and challenges, we offer several key takeaways for the larger field of creative placemaking funders and practitioners. Creative placemaking encompasses a wide array of practices, including artist live/ work developments, festivals, public art, creative economy initiatives, pop-up galleries, arts districts, and the use of arts to advance other functional domains from transportation to recycling. Those interested in creative placemaking planning processes and university-community collaborations will find the most direct comparability of experience. Since partnerships, however, form a core creative placemaking tenant, as advanced by the NEA and ArtPlace, a wide swath of practitioners and funders may benefit from the initiative's lessons learned. Below, we expand on each of these broader insights.

Initiators: Move Beyond Make or Break

"Zealous nuts." That's how Project for Public Spaces characterizes individuals that get things done against all odds.

There is no cookie cutter template for an effective creative placemaking initiator, but individual passion and dedication does appear crucial for driving projects forward. Blue brought certain attributes to the table – determination, resourcefulness, intellectual curiosity, and an ability to connect people and cultivate opportunities. She sought out Spillette for his project organizing skills, political savvy, and pragmatism. The absence of other skill sets in core leadership – such as clear and consistent writers – hamstringed the project.

Because the strengths and weaknesses of individual leaders so heavily influence a project's character and odds of success, funders may wish to give additional weight and consideration to these factors when deciding in which projects to invest. For finalists, they might call references and probe the initiator's strengths and weaknesses vis-à-vis the project.

Similarly, prospective creative placemakers should try to candidly self-assess their strengths and weaknesses. Do they have a compelling vision that a wide array of stakeholders could rally behind? How connected are they to political gatekeepers? Do they have community entrée? What is their leadership style – charismatic and highly visible, or someone who savvily advances the chess game behind the scenes? Is this project their main passion/focus, or are their attentions heavily divided? Do they have a track record of seeing projects through to completion? Have they successfully raised funds in the past? Leaders come in many styles, but through critical self-reflection, organizers can identify deficiencies and fill holes by recruiting others with specific talents to an initiative.

Attracting Political Will: Balance the Holistic and Specific

Creative placemaking efforts explore how a place's physical and social character can strategically be shaped around arts and cultural assets. It can animate public and private spaces, rejuvenate structures and streetscapes, improve local business viability and public safety, and bring diverse people together to celebrate, inspire, and be inspired. With its broad-ranging possible outcomes, the initiative's project organizers and participants devoted considerable time and energy into understanding what creative placemaking meant and then, specifically, how they wanted to apply it to their local situation. The definition they arrived at emphasizes community empowerment, good design, and artistic and cultural enhancements:

The goal of the Southeast Houston Arts Initiative is to transform Southeast Houston through community-based

creative placemaking – empowering residents to bring values and community history to effect change through well-designed improvements to the physical environment enhanced by artistic and cultural expression projects.

The diligent soul-searching around creative placemaking resulted in a strategic plan that reflects community priorities and connects and enhances physical assets. However, some participants grew weary of broad explorations:

I think it was kept broad for too long. They lost us because of that...They wanted all of us to learn placemaking together. But a little hierarchy wouldn't hurt.

- Anonymous interviewee

We've talked about the meandering nature of it... My enthusiasm for what came out of it is, in part, thankfulness that we came up with something that seemed concrete at the end. I would encourage a more concrete premise with outcomes at the beginning. – Patrick Peters, University of Houston

Prospective initiators of creative placemaking projects face a challenge. Ideas must be organic and broad enough to surface and embrace community directed priorities. They should exploit connections and synergies to attract a big political tent of stakeholders that can champion the cause. However a specific, compelling vision can sometimes more effectively attract and concentrate support. While there are no hard and fast rules on how to achieve an effective balance between the organic/holistic and specific/tangible, creative placemakers should regularly seek feedback from stakeholders. Good faith efforts need to strive for flexibility and openness, as well as consistency and commitment to the core vision that inspired and motivated the initial foray.

Tell Your Story Clearly, Often, Through Multiple Modes

Our evaluation role offered us a unique glimpse into the Southeast Houston Arts Initiative. We diligently tried to follow the project's developments to understand what it was and evaluate it effectively. The project's evolutions and the sheer number of events, activities, and spin-off projects continues to astound us. Through our interviews, we learned that even core working group members were not fully aware of the scope of activity happening under the Southeast Houston Arts Initiative's umbrella.

Creative placemaking practitioners, please tell your story! Even the best accomplishments will have limited impact, if people are not made aware of them. Loudly celebrate small, tangible milestones such as securing new funding, or the launch of a spin-off event. Clear communication, consistency of message, and regular updates allow initiatives to keep supporters in the fold and attract new ones. Press releases, websites, flyers, social media, blog posts, e-newsletters, and face-to-face/phone updates all can expand the visibility and reach of your efforts. Limited resources might tempt you to forgo a website, branded identity, or printed/designed flyers, but bear in mind that for the Southeast Houston Arts Initiative, such measures took a toll on community engagement. Free blogs and/or Facebook pages, if consistently updated, may provide a cost-effective stopgap solution to a stand-alone website. Creative placemakers should plan for how they will tell their story – what modes are most effective for your target audiences? What will your budget allow and are there in-kind ways to augment it? How can you best exploit your strengths, be they writing, video interviews, or graphic design? How can you attract people with these skills to your initiative?

Offer Hands-on, Generative Activities Throughout

In hindsight, both initiative project organizers and working group members wished they had offered more generative activities earlier and throughout the planning process, such as charrettes, the community celebration, or temporary demonstration events. While the listening sessions provided participants with a foundation of knowledge about the assets and challenges facing Southeast Houston, people were also just eager to get their hands dirty – listen less and contribute more:

People need to feel the experiential process...They spend half the time introducing people...show them something that translates; demonstrate options; provide hands-on, tangible creative processes that are tactile and visible. Right now it's a lot of talk.

Anonymous Stakeholder/Steering Committee Member

In general, when dealing with communities, people are overly sensitive to figuring out identity versus activities that will reveal identity, stakeholders, and creatives that live there. I would move to activities at a more accelerated pace and offer more activities and less listening sessions.

- Matthew Lennon, Houston Arts Alliance

Partnerships: Invest in Thorough, Upfront Explorations

Creative placemaking planning processes have inherently messy and unpredictable tendencies, and wonderful opportunities can arise through organic approaches. Because they also emphasize cross sector partnerships, however, thorough pre-project explorations lay a critical foundation for success. How would the proposal benefit different partners or their constituents? What skills and resources could each partner provide? What holes remain and how might other partners or hired outside talent augment the initiative? Given limited time and focus, it is all too tempting for co-partnering applicants to sign-off on a proposal and worry about the details only if and when they get funded. Out of recognition that many creative placemaking grant opportunities are highly competitive, funders that first invite a brief letter of interest and then a full proposal from a narrower tier of applicants minimize applicants' time costs, while encouraging competitive applicants to put in necessary time to vet their idea and its logistics. As with the Southeast Houston Arts Initiative, if a funding award is made considerably below that of the requested amount, the nature and scope of the project may radically shift. No applicant receiving only a fraction of what they requested wants to jump through more hoops to get it. However, funders that include a formalized process that confirms that all partners have revisited the revised project scope and are on the same page about their respective

interests, stakes, roles, and responsibilities within it, improve its prospects of success.

Keep the Creative in Creative Placemaking

The perceived ambiguity around the role of artists in the Southeast Houston Arts Initiative pushes the question of how central arts and cultural assets must be for an effort to constitute creative placemaking, as opposed to another planning approach (albeit respected and/or effective). Artist Carrie Schneider reflected that the participants in the Spring 2012 iteration of the artist working group, "weren't sure if they were really supposed to get into it, and, if so, what they were going to get out of it. Or, if they were just there to satisfy an item." The Southeast Houston Arts Initiative also drew inspiration from the more established practice of placemaking, with its roots stemming from 1960s visionaries Jane Jacobs and William H. Whtye. As applied by the Project for Public Spaces, "placemaking is a multi-faceted approach to the planning, design and management of public spaces... Placemaking capitalizes on a local community's assets, inspiration, and potential, ultimately creating good public spaces that promote people's health, happiness, and wellbeing...Placemaking is both a process and a philosophy."7 The Southeast Houston Arts Initiative also overlaps with the tradition of advocacy planning, first advanced by Paul Davidoff in 1965, which features public participation as its central tenet, and encourages minority and under represented voices to be part of planning decisions. Creative placemaking is a rapidly evolving discipline, with funders, policy makers and practitioners, advancing alternative definitions.8 The NEA houses the Our Town grant program within its design discipline and counts architects and designers as artist occupations. It was Maurice Cox, the former NEA design director, who first encouraged Southeast Houston Arts Initiative participants to shift their understanding of art to include not just traditional art objects (murals and sculptures), but also well designed spaces. The opportunities for arts and culture to advance other functional domains including transportation, planning, infrastructure, and workforce development, and vice versa is one of the things that most excites proponents. However, I strongly advocate that policy makers and funders continue to root creative placemaking in arts and cultural assets; that it is something more than placemaking initiatives that include some arts enhancements. Perhaps, "What is creative placemaking?" is as subjective a question as, "What is art." However, practitioners need to reflect and dialogue deeply to clarify what approach best meets the needs of their communities and to articulate the ways in which artists, or other arts and cultural assets can add unique and specific value to advance their objectives.

⁷ Project for Public Spaces, "What Is Placemaking?," PPS: Project for Public Spaces, n.d., http://www.pps.org/reference/what is_placemaking/.

⁸ Anne Gadwa Nicodemus, "Creative Placemaking 2.0," *GlAreader*, Summer 2012.

Support Opportunities for Field Building

Lastly, Southeast Houston Arts Initiative's project organizers hungered for more opportunities to learn from their peers, and they are not alone. I frequently hear others, who try their hand at creative placemaking, clamor for more information about what has been effective elsewhere, why, and how it was accomplished. Blue and her colleagues went far beyond most to learn from leading thinkers and share those practices. They brought speakers to Houston to give presentations and seminars and sent delegations to conferences and workshops in California, Maryland, and New York. Through this case study evaluation, the initiative shares their experience with others, so that they can build upon it. Blue also wished for a grantee convening or orientation to have an opportunity to learn from others about what worked and what did not. Spillette suggested written case studies, online seminars and YouTube videos. To the degree that creative placemaking proponents can exchange ideas and information, both understanding and the practice itself can be strengthened.

This in-depth case study, adds to our understanding of the range of dynamics that underpin creative placemaking. Though it is just one window, it offers considerable insights, with broad implications for the field: the importance of leaders' attributes; the tensions around specificity of vision to attract political will; how critically important clear and consistent communication is to rally and deepen support; the value of hands-on generative explorations for public participation; defining partners' roles and objectives, especially up-front, to increase the odds of successful collaboration; the need to clarify artists and/or arts and culture activities' unique value and pair with appropriate support; and lastly, the interest in sharing lessons learned to improve the field of practice.

Conclusions

The Southeast Houston Arts Initiative realized a staggering number of achievements. Most notably, a strategic planning process provided numerous opportunities for collaborative learning. The resulting plan advances healthy connectivity through a bike/hike trail that links areas assets and new spaces for cultural programming. The initiative also supported the development of three pilot artwork installations at the Park at Palm Center and its community garden. Asakura commented, "It's much more than anybody could anticipate. In reality, it's amazing how it got done."

How did it get done? By marrying a resourceful, curious initiator and a commitment to community empowerment. By cultivating collaborations with university professors and research centers, design and architecture groups, and community organizations. By courting buy-in and support from key agencies and area property owners. By connecting Southeast Houston to inspiring thinkers and practitioners from around the country. Through an innovative celebration that allowed community members to generate ideas on Southeast Houston's past, present and future through multiple modes of creative expression. Along the way, the project's scope contracted, and then grew back out; organizers grappled with funding reductions and shifts in project partners' geographic focus, while honoring interests in larger, holistic connections. The initiative sustained a range of challenges – struggles to clearly convey objectives and limited communication resources; difficulty engaging Latino residents, youth, and renters, and mobilizing passion for the Park at Palm Center and creative placemaking; a lack of clarity around artists' roles, and funding and sustaining their involvement; and mixed success leveraging institutional partners and stakeholders. These challenges, as well as funding and arriving at a viable organization structure, will continue to influence the odds of successful implementation. We draw out overarching lessons from the initiative's strengths and challenges that can inform creative placemaking funders and other practitioners.

The project organizers and core working group members take pride in what the Southeast Houston Arts Initiative has accomplished. Fedrick felt that the project achieved its objectives "1000 percent." She said, "With that little money it is impressive...This money went a long way for Houston." They feel optimistic they will incrementally advance its strategies.

The ultimate proof will be in the pudding - to what degree will elements of strategic plan be implemented? Will they successfully advance healthy connectivity and/ or other livability objectives? The initiative's initial impacts, however, provide a promising foundation from which to build. The planning process broadened a wide swath of Houstonian's perspectives on creative placemaking and the roles of arts and design. It advanced civic engagement by encouraging community members to actively shape their environment. It fostered interaction across sectors and institutions and between lay-people and design professionals. The demonstration platform, solar art shed, and Community Print Path artwork installations at the Park at Palm Center and its community garden are expected to promote interest in gardening and healthy eating, increase community investment in the park, invite dialog, and provide educational opportunities.

The Southeast Houston Arts Initiative has also already helped catalyze a number of spin-off initiatives. These include the youth architecture studio (a collaboration between HNOMA and Houston Texans YMCA); the youth-driven community mapping blog, BayouVoices; landscaping interventions and a tour of Brays Bayou for artists and residents. Blue sees this as strong evidence that the Southeast Houston Arts Initiative is "going beyond just the activity. It's building stepping stones to create this web that will allow things to be able to happen and continue to happen in this community." The degree of future political will and financial support will essentially determine how far and deep this web will permeate. Thorough its deep explorations of what creative placemaking is and how it can benefit Southeast Houston, the Southeast Houston Arts Initiative has demonstrated its sincere commitment to community empowerment, and critical self-learning. We look forward to watching the momentum build.

Appendices

A. Interview and Focus Group Participants

Name, affiliation, interview/focus group dates, (additional project working groups/roles)*

Core Working Group

Project Organizers and Consultants Carroll Blue, University of Houston Center for Public History and the Dawn Project, March 5 and July 10, 2012 (SC, NMTPS, AC) Gwen Fedrick, Grace Strategic Consulting, July 9 and 12, 2012 (CL) Steve Spillette, Spillette Consulting, March 5 and July 6, 2012 (SC, NMTPS)

Community Leadership

Cean Cotton, July 9, 2012 Roland Cotton, The La Salette Place Civic Club, July 9, 2012 (AC) Dr. Teddy McDavid, OST Community Partnership, July 9, 2012 Preston Roe, Super Neighborhood 68, March 5 and July 9, 2012 (SC) Paulette Wagner, MacGregor Trails Civic Association, March 5 and July 9, 2012 (SC, NMTPS) Wilbert O. Taylor, Jr., University Oaks Civic Club,!March 5 and July 9, 2012

Other Core Group Members

Cedric Douglas, Independent Architect, March 6 and July 10, 2012 (AC, GC) Breanna Cotton, July 11, 2012 (YO) Krist Bender, Houston Advanced Research Center, March 6 and July 12, 2012 (NM/DP, NMTPS, YO, TA) Patrick Peters, University of Houston College of Architecture, July 10, 2012 (SC, NM/DP, NMTPS, AC)

Steering/Stakeholders Committee

Anonymous, July 9, 2012 Michelle Barnes, Community Artist's Collective, March 7, 2012 (NMTPS, AC) Minnette Boesel, City of Houston Mayor's Assistant for Cultural Affairs, March 5 and July 12, 2012 (AC) Pricilla Graham, Houston Texans YMCA, July 9, 2012 Jason McLemore, Greater Southeast Management District, March 5 and July 9, 2012 Theola Petteway, OST/Almeda Corridors Redevelopment Authority, March 5 and July 12, 2012 Minister Robert S. Muhammad, NTE Planning Consultants and Muhammad Mosque No. 45,March 5, 2012

Other Interviewees

Anonymous, March 6, 2012
Keiji Asakura, Asakura Robinson, March 6 and July 11, 2012 (NMTPS, TA)
Karen Farber, University of Houston Cynthia Woods Mitchell Center for the Arts, July 10, 2012
Jonathon Glus, Houston Arts Alliance, March 7, 2012
Robert Miles Kemp, Variate Labs, July 12, 2012 (TA)
Matthew Lennon, Houston Arts Alliance, July 11, 2012
Zakcq Lockrem, Asakura Robinson and Social Agency Lab, July 12, 2012
Timothy Mose, HNOMA, March 6, 2012 (NM/DP, NMTPS)
Floyd Newsum, Artist and Art Professor at University of Houston Downtown, March 6, 2012 (AC)
Carrie Schneider, Independent Artist, July 9, 2012 (GC)
LaTanya Stevenson, HNOMA, July 10, 2012

*Additional project working groups/roles: Steering/Stakeholder Committee (SC); New Media/Design Professional (NM/DP); New Media and Technology for Public Space Committee (NMTPS); Artists' Council (AC); Community Leadership (CL); Youth Outreach (YO); Technical Advisors (TA); GoCREATE artists group (GC)



B. Survey on Southeast Houston Arts Initiative Public Events

Survey Dates: June 21 – July 18, 2012 Mode: Internet survey delivered online via Zoomerang

We emailed invitations to all attendees of Southeast Houston Arts Initiative public events, for which email addresses had been captured via sign-in sheets (155 individuals). To encourage participation, we sent three email reminders and offered respondents an opportunity to enter a drawing for four \$50 gift cards. Our final response rate was 22.7 percent (28 complete, 5 partials) out of 145 valid email addresses. Sign-in sheets indicate that 34 percent of our survey pool attended multiple events. The number of survey respondents that attended multiple events was only slightly higher, 36 percent. However, due to selection bias, survey findings may not be representative of the entire population of Southeast Houston Arts Initiative participants. Respondents may be among those more content, or dissatisfied, with the initiative or its public events. Our survey also fails to capture those that did not attend events, be it from lack or awareness, lack of interest, or other reasons.

Community Representatives Listening Session (January 17)5MacGregor Park/Bayous and Waterways Listening Session (February 13, held at Parks and Recreation headquarters)14Robert Miles Kemp's Interactive Architecture Seminar (February 24, held at the offices of Asakura Robinson)8Economic Development and Housing Listening Session (February 29, held at One Delta Plaza)8Community Institutions and Education Listening Session (March 20, held in Judge Burney's Court Room)12Transportation and Infrastructure Listening Session (April 3, held in Judge Burney's Court Room)9Organizational and Funding Capacity Listening Session (April 11, held in Judge Burney's Court Room)11Project for Public Spaces' Placemaking Seminar (May 11, held at Palm Center)9Workshop on Future Opportunities-Park at Palm Center and University of Houston (May 14, held at Palm Center)11	#	%
Community Representatives Listening Session (January 17)5MacGregor Park/Bayous and Waterways Listening Session (February 13, held at Parks and Recreation headquarters)14Robert Miles Kemp's Interactive Architecture Seminar (February 24, held at the offices of Asakura Robinson)8Economic Development and Housing Listening Session (February 29, held at One Delta Plaza)8Community Institutions and Education Listening Session (March 20, held in Judge Burney's Court Room)12Transportation and Infrastructure Listening Session (April 3, held in Judge Burney's Court Room)9Organizational and Funding Capacity Listening Session (April 11, held in Judge Burney's Court Room)11Project for Public Spaces' Placemaking Seminar (May 11, held at Palm Center)9Workshop on Future Opportunities-Park at Palm Center and University of Houston (May 14, held at Palm Center)11	7	21
MacGregor Park/Bayous and Waterways Listening Session (February 13, held at Parks and Recreation headquarters)14Robert Miles Kemp's Interactive Architecture Seminar (February 24, held at the offices of Asakura Robinson)8Economic Development and Housing Listening Session (February 29, held at One Delta Plaza)8Community Institutions and Education Listening Session (March 20, held in Judge Burney's Court Room)12Transportation and Infrastructure Listening Session (April 3, held in Judge Burney's Court Room)9Organizational and Funding Capacity Listening Session (April 11, held in Judge Burney's Court Room)11Project for Public Spaces' Placemaking Seminar (May 11, held at Palm Center)9Workshop on Future Opportunities-Park at Palm Center and University of Houston (May 14, held at Palm Center)11	10	30
Robert Miles Kemp's Interactive Architecture Seminar (February 24, held at the offices of Asakura Robinson)8Economic Development and Housing Listening Session (February 29, held at One Delta Plaza)8Community Institutions and Education Listening Session (March 20, held in Judge Burney's Court Room)12Transportation and Infrastructure Listening Session (April 3, held in Judge Burney's Court Room)9Organizational and Funding Capacity Listening Session (April 11, held in Judge Burney's Court Room)11Project for Public Spaces' Placemaking Seminar (May 11, held at Palm Center)9Workshop on Future Opportunities-Park at Palm Center and University of Houston (May 14, held at Palm Center)11	5	15
Economic Development and Housing Listening Session (February 29, held at One Delta Plaza)8Community Institutions and Education Listening Session (March 20, held in Judge Burney's Court Room)12Transportation and Infrastructure Listening Session (April 3, held in Judge Burney's Court Room)9Organizational and Funding Capacity Listening Session (April 11, held in Judge Burney's Court Room)11Project for Public Spaces' Placemaking Seminar (May 11, held at Palm Center)9Workshop on Future Opportunities-Park at Palm Center and University of Houston (May 14, held at Palm Center)11	14	42
Community Institutions and Education Listening Session (March 20, held in Judge Burney's Court Room) 12 Transportation and Infrastructure Listening Session (April 3, held in Judge Burney's Court Room) 9 Organizational and Funding Capacity Listening Session (April 11, held in Judge Burney's Court Room) 11 Project for Public Spaces' Placemaking Seminar (May 11, held at Palm Center) 9 Workshop on Future Opportunities-Park at Palm Center and University of Houston (May 14, held at Palm Center) 11	8	24
Transportation and Infrastructure Listening Session (April 3, held in Judge Burney's Court Room) 9 Organizational and Funding Capacity Listening Session (April 11, held in Judge Burney's Court Room) 11 Project for Public Spaces' Placemaking Seminar (May 11, held at Palm Center) 9 Workshop on Future Opportunities-Park at Palm Center and University of Houston (May 14, held at Palm Center) 11	8	24
Organizational and Funding Capacity Listening Session (April 11, held in Judge Burney's Court Room) 11 Project for Public Spaces' Placemaking Seminar (May 11, held at Palm Center) 9 Workshop on Future Opportunities-Park at Palm Center and University of Houston (May 14, held at Palm Center) 11	12	36
Project for Public Spaces' Placemaking Seminar (May 11, held at Palm Center) 9 Workshop on Future Opportunities-Park at Palm Center and University of Houston (May 14, held at Palm Center) 11	9	27
Workshop on Future Opportunities-Park at Palm Center and University of Houston (May 14, held at Palm Center) 11	11	33
	9	27
Community Celebration and Workshop (May 19, held at Palm Center) 11	11	33
	11	33
Design Charrette (May 31, held at Palm Center) 12	12	36

Q2. What motivated you to attend? Please select all that apply.	#	%
I presented on a topic.	8	24
I was interested in the content.	24	73
I was interested in the larger creative placemaking effort.	21	64
I wanted to contribute ideas to improve Southeast Houston/Greater Third Ward.	18	55
I went to support one of the presenters or organizers.	9	27
I was asked to go by a neighbor or community representative.	4	12
I went to network.	4	12
I wanted to learn new skills.	5	15
Other, please specify.	10	30

Q3. What discouraged you from attending more Our Town Southeast Houston events? Please select all that apply.	#	%
Unaware of other events	13	43
Uninterested in the topics	0	0
Thought the formats would be boring	0	0
Too busy with work and/or personal life	12	40
Inconvenient locations	0	0
Inconvenient times	6	20
Didn't know what the point of the event was	2	7
Didn't know what the goals were of the larger creative placemaking effort	1	3
Uninterested in supporting the larger creative placemaking effort	0	0
Past negative experiences with other studies and/or planning efforts	0	0
Other, please specify	7	23

Q4. Please rate the degree to which you felt that Our Town Southeast Houston's events met the following objectives. Answer for all events in which you participated. The events helped							
	Strongly Disagree	Disagree	Agree	Strongly Agree	No Opinion		
	d knowledge a east Houston.	and thinking	about a ra	inge of important to	opics for		
#	1	1	14	15	1		
%	3	3	44	47	3		
	e and spark con utheast Housto		mbers' im	aginations about o	pportunities		
#	1	0	18	13	0		
%	3	0	56	41	0		
	unity members for improving S			nd/or architects ger	nerate creative		
#	1	0	12	18	1		
%	3	0	38	56	3		
	e artists, desig and ways of wo		r architects	s with opportunities	to learn new		
#	1	5	14	8	3		
%	3	16	45	26	10		
	wer the Southe		n commun	ity through increase	ed awareness		
#	1	1	13	13	3		
%	3	3	42	42	10		
				ity through increase eir goals for commu			
#	1	2	15	11	3		
%	3	6	47	34	9		
	new connectic practitioners,			chitects, design pro ss people.	ofessionals, new		
#	1	2	11	14	4		
%	3	6	34	44	12		
design	ers and artists	understand	l residents	' perspectives.			
#	1	0	18	7	5		
%	3	0	58	23	16		
reside	nts understand	d designers'	and artists	s' perspectives.			
#	1	3	19	4	5		
%	3	9	59	12	16		
	ensure that the larger creative placemaking strategic plan reflected the priorities of the Southeast Houston community.						
#	1	1	11	11	7		
%	3	3	35	35	23		

Q5. Please feel free to share your thoughts on anything that you personally took away from the Our Town Southeast Houston events (for example contributions that you made or new impressions, insights, knowledge, or connections).

Q6. Please rate the relative strengths and weaknesses of Southeast Houston Our Town's events with regards to public participation. The events successfully engaged... Strongly Disagree Disagree Agree Strongly Agree homeowners in Southeast Houston/Greater Third Ward. # % renters in Southeast Houston/Greater Third Ward. # % older residents and seniors. # % youth/young adults. # % artists. # % practitioners of digital technology, social Internet media, and website design. # % professionals working in architecture, design, or planning. # % government officials. # % representatives of civic clubs and self-improvement groups. # % representatives of community schools and other civic institutions. # % faith communities. # % leaders in the Southeast Houston/Greater Third Ward business community. # % African Americans/people of African descent. # % people of Latino, Hispanic, or Chicano racial/ethnic identities. # %

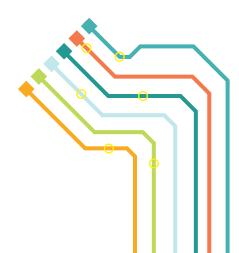
Q7. Please feel free to tell us more about public participation in Our Town Southeast Houston's events, including what worked, opportunities for improvement, and/or specific suggestions for others attempting similar work in the future. You may include comments about groups not listed above.

Q8. Please rate the Our Town Southeast Houston listening sessions and other events with regards to content.								
	Strongly Disagree	Disagree	Agree	Strongly Agree	No Opinion			
	tening sessior the Southeast			most importai	nt issues			
#	0	2	9	9	7			
%	0	7	33	33	26			
	acemaking ser unity to new th				ston			
#	0	1	12	9	5			
%	0	4	44	33	19			
l was e	I was engaged by the speakers and inspired by the topics.							
#	0	0	10	12	5			
%	0	0	37	44	19			
I felt satisfied with the balance between discussing current issues/ needs and providing opportunities to work towards solutions.								
#	0	0	12	9	6			
%	0	0	44	33	22			

Town Southeast Houston events might have been improved.							e Oui ed.	
	Not important	2	3	Neutral	5	6	Very important	No Opinion
More of	More discussion among presenters							
#	3	0	2	8	2	6	3	2
%	12	0	8	31	8	23	12	8
More of	discussion bet	ween auc	lience m	embers and	d present	ers		
#	1	0	0	2	7	9	6	2
%	4	0	0	7	26	33	22	7
More of	discussion amo	ong audie	ence mei	mbers them	selves			
#	0	0	1	7	5	9	3	2
%	0	0	4	26	19	33	11	7
More h	nands-on proje	ects						
#	2	0	1	3	8	6	6	1
%	7	0	4	11	30	22	22	4
More a	artist-led intera	ctive exp	eriences	i i				
#	0	1	1	4	7	8	5	1
%	0	4	4	15	26	30	19	4
More t	ake-home ma	terials						
#	1	3	0	10	8	2	2	1
%	4	11	0	37	30	7	7	4
More p	oosting of cont	ent on a	website/t	olog				
#	0	0	0	6	5	0	15	1
%	0	0	0	22	19	0	56	4
More use of social media to continue dialogue								
#	0	1	0	3	4	5	13	1
%	0	4	0	11	15	19	48	4
More i	nspiring venue	es						
#	1	0	2	9	1	6	5	3
%	4	0	7	33	4	22	19	11

Q9. Please rate the following suggestions for ways in which the Our

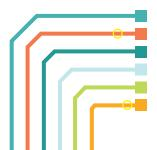
Q10. Please feel free to share your thoughts on which offerings were the most valuable to you. For future similar efforts, would you propose any alternative or complementary activities? If so, what?



Q11. Which of the following describes you? Please select all that apply.	#	%
Live in Southeast Houston/Greater Third Ward	7	25
Work in Southeast Houston/Greater Third Ward	9	32
Own or manage a business/commercial property in Southeast Houston/Greater Third Ward	4	14
Representative of a civic club or self-improvement group	5	18
Leader in the business community	2	7
Artist	4	14
New media practitioner	3	11
Professional working in architecture, design, or planning	16	57
Government official	1	4
Representative of a community school or other civic institution	1	4
Other, please specify	6	21

Q12. If you wish to enter the drawing for four \$50 gift cards, or receive follow up information on this evaluation, please check the boxes that apply and provide contact information below.

Q13: Optional contact information for \$50 drawing and/or mailing list.









 $\stackrel{1}{\mathrm{L}_2}$ TEXAS LEARNING & C COMPUTATION CENTER





ст

UNIVERSITY of HOUSTON CENTER for PUBLIC HISTORY